NOTICE OF PROPOSAL

The Flintshire County Council (Various Roads, Flintshire) (20mph Speed Limits and 20mph Zones) (Revocation) Order 202x

The Flintshire County Council hereby gives notice that it proposes to make an Order under Section 84 of the Road Traffic Regulation Act 1984, and of all enabling powers, the general effect of which will be to:

a) Revoke the existing 20 mph and 20 mph Zones Speed Limit Orders listed in the Schedule below. This is due to the Welsh Government default 20 mph Speed restriction due to be implemented from September 17th 2023 and those Orders no longer being required and Restricted Road status as defined by Section 82 of the Act will be therefore be returned on the length of roads contained within these Orders:-

SCHEDULE Existing 20 mph and 20mph Zone Speed Limit Orders to be revoked.

THE FLINTSHIRE COUNTY COUNCIL

(LEACHES LANE, HAWARDEN WAY, FOXES CLOSE, EARLE'S CRESCENT, FIELD VIEW, COTTAGE LANE, THE PADDOCK, COLLIERY LANE, WILTON ROAD, WILLOW LANE, HAMPTON AVENUE, CLOS COED, MARNEL DRIVE, MANCOT ROYAL CLOSE, CROSSWAYS, MANCOT WAY, ASHFIELD CRESCENT, MAXWELL AVENUE, WENLOCK CRESCENT, SUNNYSIDE, DEINIOL'S ROAD, OAKLEY ROAD, LEACHES CLOSE, OAK COURT, ORCHARD CLOSE, WESTWAY AND MANCOT LANE, MANCOT)

(20 mph Speed Limit and 20mph Zone) Order 2020

THE FLINTSHIRE COUNTY COUNCIL
(CHURCH STREET, FEATHER STREET, MARKET SQUARE / Y FARCHNAD AND
STATION FORECOURT, FLINT)
(20 mph Speed Limit and 20 mph Zone) Order 2020

THE FLINTSHIRE COUNTY COUNCIL
(Ffordd Pennant and Service Road, Maes Pennant, Mostyn)
(20 mph Speed Limit Zone) Order 2018

THE FLINTSHIRE COUNTY COUNCIL

(KING GEORGE STREET, MOSTYN STREET, WOODLAND STREET, WOODLAND CRESECENT, PLYMOUTH STREET, UNNAMED ROAD, VICTORIA ROAD, ROWDEN STREET, BEACONSFIELD ROAD, KINGSWAY, ROWDEN CRESCENT, VICTORIA CRESCENT, GLADSTONE STREET, GARDEN WAY, QUEENSWAY, TALIESIN AVENUE, MILL VIEW ROAD, LLEWELYN STREET, SHOTTON) (20 mph Speed Limit and 20mph Speed Limit Zone) Order 2021

THE FLINTSHIRE COUNTY COUNCIL
(VARIOUS ROADS WITHIN BUCKLEY, MYNYDD ISA, DRURY, NEW BRIGHTON,
BURNTWOOD, BRYN Y BAAL AND ALLTAMI, FLINTSHIRE)

(20 mph Speed Limit) Order 2022

THE FLINTSHIRE COUNTY COUNCIL
VARIOUS ROADS IN BUCKLEY, MYNYDD ISA, NEW BRIGHTON, ALLTAMI, DRURY,
BRYN Y BAAL AND BURNTWOOD (VARIOUS ROADS) (20MPH, 30MPH, 40MPH,
50MPH AND NATIONAL SPEED LIMITS. RESTRICTED AND DERESTRICTED ROADS)
(AMENDMENT NO. 01) ORDER 2022

The Flintshire County Council (Grosvenor Street, Victoria Road, Alexandra Road and Gas Lane, Mold) (20mph Speed Limit) Order 2018

THE FLINTSHIRE COUNTY COUNCIL
(BROUGHTON HALL ROAD, CHURCH ROAD, CLEDWEN ROAD AND CADNANT
COURT, BROUGHTON)
(20 mph Speed Limit Zone) Order 2019

THE FLINTSHIRE COUNTY COUNCIL (York Road, Connah's Quay) (20 mph Speed Limit Zone) Order 2018

THE FLINTSHIRE COUNTY COUNCIL
CROSS STREET, WELL STREET, PANTON PLACE AND HIGH STREET, HOLYWELL
(20MPH SPEED LIMIT ZONE) ORDER 2019

THE FLINTSHIRE COUNTY COUNCIL
(Strand Walk, Strand Park and Adjacent Roads, Holywell)
(20 mph Zone) Order 2013

THE FLINTSHIRE COUNTY COUNCIL
(VARIOUS ROADS) (20MPH, 30MPH, 40MPH, 50MPH AND NATIONAL SPEED LIMITS.
RESTRICTED AND DERESTRICTED ROADS LIMIT) ORDER 2021

The Flintshire County Council
(B5101 Ffynnon Farm (Unclassified Road) Llanfynydd)
(20mph Speed Limit) Order 2016

The Flintshire County Council (B5101 Llanfynydd) (20mph Speed Limit) Order 2015

THE FLINTSHIRE COUNTY COUNCIL
(KNOWLE LANE AND MOUNTAIN CLOSE BUCKLEY)
(20 mph Speed Limit Zone) Order 2019

A copy of the Notice, the proposed Order and a statement of the Council's reasons for proposing to make the Order, may be inspected during normal opening hours at:-

- 1. Connahs Quay Connects, Wepre Drive, Connah's Quay, Flintshire, CH5 4HA
- 2. Holywell Connects, Old Town Hall, High Street, Holywell, CH8 7TD
- 3. Buckley Connects, Buckley Library, The Precinct, Buckley, Flintshire, CH7 2EF
- 4. Mold Connects, Mold Library, Earl Road, Mold, Flintshire, CH7 1AP
- 5. Flint Connects Centre, Church Street, Flint CH6 5BD

And online on our website at www.Flintshire.gov.uk > Resident > Roads, Streets and Travel > Traffic Regulation Order or you can request a copy of the documents by emailing Streetscene@flintshire.gov.uk or by calling 01352701234.

Objections to the proposed Order, together with the grounds on which they are made should be sent in writing to the undersigned at the address below (quoting reference SS/JB/REVOC) or by emailing Transportstrategyconsultation@flintshire.gov.uk by Friday 08th September 2023.

Kwing

Katie Wilby, Chief Officer (Streetscene & Transportation), County Hall, Mold, Flintshire. CH7 6NF Friday 18th August 2023

The Flintshire County Council (Various Roads, Flintshire) (20mph Speed Limits and 20mph Zone) (Revocation) Order 202x

<u>ORDER</u>

as within

Katie Wilby
Chief Officer (Streetscene and Transportation)
Flintshire County Council
County Hall
Mold
Flintshire
CH7 6NF

The Flintshire County Council (Various Roads, Flintshire) (20mph and 20mph Zone Speed Limits) (Revocation) Order 202x

The Flintshire County Council (hereinafter referred to as "the Council") in exercise of its powers under Section 84 and Part IV of Schedule 9 of the Road Traffic Regulation Act 1984 (hereinafter referred to as the "Act of 1984") and all other enabling powers and after consultation with the Chief Officer of Police in accordance with Part III of Schedule 9 to the Act of 1984, hereby makes the following Order:

- 1. The length of roads specified in the Schedule to this Order shall become restricted roads for the purposes of Section 81 of the Road Traffic Regulation Act 1984.
- 2. In this Order except where otherwise stated any reference in this Order to a numbered Article or Schedule is a reference to the Article or Schedule bearing that number in this Order
- 3. No person shall drive any motor vehicle at a speed exceeding 20 miles per hour on the length of roads specified in the Schedule to this Order.
- 4. The Interpretation Act 1978 shall apply for the interpretation of this Order as it applies for the interpretation of an Act of Parliament.
- 5. This Order shall come into operation on the xxth xx 202- and may be cited as The Flintshire County Council (Various Roads, Flintshire) (20mph and 20mph Zone Speed Limits) (Revocation) Order 202x

SCHEDULE <u>Existing 20 mph and 20mph Zone Speed Limit Orders to be revoked.</u>

THE FLINTSHIRE COUNTY COUNCIL
(LEACHES LANE, HAWARDEN WAY, FOXES CLOSE, EARLE'S CRESCENT,
FIELD VIEW, COTTAGE LANE, THE PADDOCK, COLLIERY LANE, WILTON
ROAD, WILLOW LANE, HAMPTON AVENUE, CLOS COED, MARNEL DRIVE,
MANCOT ROYAL CLOSE, CROSSWAYS, MANCOT WAY, ASHFIELD
CRESCENT, MAXWELL AVENUE, WENLOCK CRESCENT, SUNNYSIDE,
DEINIOL'S ROAD, OAKLEY ROAD, LEACHES CLOSE, OAK COURT, ORCHARD
CLOSE, WESTWAY AND MANCOT LANE, MANCOT)
(20 mph Speed Limit and 20mph Zone) Order 2020

THE FLINTSHIRE COUNTY COUNCIL
(CHURCH STREET, FEATHER STREET, MARKET SQUARE / Y FARCHNAD
AND STATION FORECOURT, FLINT)
(20 mph Speed Limit and 20 mph Zone) Order 2020

THE FLINTSHIRE COUNTY COUNCIL
(Ffordd Pennant and Service Road, Maes Pennant, Mostyn)
(20 mph Speed Limit Zone) Order 2018

THE FLINTSHIRE COUNTY COUNCIL

(KING GEORGE STREET, MOSTYN STREET, WOODLAND STREET, WOODLAND CRESECENT, PLYMOUTH STREET, UNNAMED ROAD, VICTORIA ROAD, ROWDEN STREET, BEACONSFIELD ROAD, KINGSWAY, ROWDEN CRESCENT, VICTORIA CRESCENT, GLADSTONE STREET, GARDEN WAY, QUEENSWAY, TALIESIN AVENUE, MILL VIEW ROAD, LLEWELYN STREET, SHOTTON)

(20 mph Speed Limit and 20mph Speed Limit Zone) Order 2021

THE FLINTSHIRE COUNTY COUNCIL
(VARIOUS ROADS WITHIN BUCKLEY, MYNYDD ISA, DRURY, NEW BRIGHTON,
BURNTWOOD, BRYN Y BAAL AND ALLTAMI, FLINTSHIRE)
(20 mph Speed Limit) Order 2022

THE FLINTSHIRE COUNTY COUNCIL
VARIOUS ROADS IN BUCKLEY, MYNYDD ISA, NEW BRIGHTON, ALLTAMI,
DRURY, BRYN Y BAAL AND BURNTWOOD (VARIOUS ROADS) (20MPH,
30MPH, 40MPH, 50MPH AND NATIONAL SPEED LIMITS. RESTRICTED AND
DERESTRICTED ROADS) (AMENDMENT NO. 01) ORDER 2022

The Flintshire County Council (Grosvenor Street, Victoria Road, Alexandra Road and Gas Lane, Mold) (20mph Speed Limit) Order 2018

THE FLINTSHIRE COUNTY COUNCIL
(BROUGHTON HALL ROAD, CHURCH ROAD, CLEDWEN ROAD AND
CADNANT COURT, BROUGHTON)
(20 mph Speed Limit Zone) Order 2019

THE FLINTSHIRE COUNTY COUNCIL (York Road, Connah's Quay) (20 mph Speed Limit Zone) Order 2018

THE FLINTSHIRE COUNTY COUNCIL
CROSS STREET, WELL STREET, PANTON PLACE AND HIGH STREET,
HOLYWELL
(20MPH SPEED LIMIT ZONE) ORDER 2019

THE FLINTSHIRE COUNTY COUNCIL
(Strand Walk, Strand Park and Adjacent Roads, Holywell)
(20 mph Zone) Order 2013

THE FLINTSHIRE COUNTY COUNCIL (VARIOUS ROADS) (20MPH, 30MPH, 40MPH, 50MPH AND NATIONAL SPEED LIMITS. RESTRICTED AND DERESTRICTED ROADS LIMIT) ORDER 2021

The Flintshire County Council
(B5101 Ffynnon Farm (Unclassified Road) Llanfynydd)
(20mph Speed Limit) Order 2016

The Flintshire County Council (B5101 Llanfynydd)

(20mph Speed Limit) Order 2015

THE FLINTSHIRE COUNTY COUNCIL (KNOWLE LANE AND MOUNTAIN CLOSE BUCKLEY) (20 mph Speed Limit Zone) Order 2019

	EAL of FLINTSHIRE CIL was hereunto affixed this oresence of :-)
CHAIRMAN		
CHIEF OFFICER	(GOVERNANCE)	
LEGAL SERVICE	ES MANAGER	
SENIOR SOLICIT	TOR	

The Flintshire County Council (Various Roads, Flintshire) (20mph Speed Limits and 20mph Zones) (Revocation) Order 202x

STATEMENT OF REASONS FOR PROPOSING TO MAKE THE ORDER

Flintshire County Council proposes to make an Order under Section 84 of the Road Traffic Regulation Act 1984, and of all enabling powers, the general effect of which will be to revoke existing 20 mph and 20 mph Zones Speed Limit Traffic Regulation Orders contained within Flintshire. This is due to the Welsh Government default 20 mph Speed restriction due to be implemented from September 17th 2023 and those Orders no longer being required and Restricted Road status as defined by Section 82 of the Act will be therefore be returned on the length of roads contained within these Orders:-

The proposals are detailed in the Public Notice and are contained in the proposed Draft Orders.

Katie Wilby,

Flintshire County Council,
Chief Officer (Streetscene & Transportation),

County Hall,

Mold, Flintshire. CH7 6NF.

Friday 18th August 2023.

THE FLINTSHIRE COUNTY COUNCIL

(LEACHES LANE, HAWARDEN WAY, FOXES CLOSE, EARLE'S CRESCENT, FIELD VIEW, COTTAGE LANE, THE PADDOCK, COLLIERY LANE, WILTON ROAD, WILLOW LANE, HAMPTON AVENUE, CLOS COED, MARNEL DRIVE, MANCOT ROYAL CLOSE, CROSSWAYS, MANCOT WAY, ASHFIELD CRESCENT, MAXWELL AVENUE, WENLOCK CRESCENT, SUNNYSIDE, DEINIOL'S ROAD, OAKLEY ROAD, LEACHES CLOSE, OAK COURT, ORCHARD CLOSE, WESTWAY AND MANCOT LANE, MANCOT)

(20 mph Speed Limit and 20mph Zone) Order 2020

ORDER

as within

Stephen O Jones
Chief Officer (Streetscene & Transportation)
Flintshire County Council
County Hall
Mold
Flintshire
CH7 6NF

THE FLINTSHIRE COUNTY COUNCIL

(LEACHES LANE, HAWARDEN WAY, FOXES CLOSE, EARLE'S CRESCENT, FIELD VIEW, COTTAGE LANE, THE PADDOCK, COLLIERY LANE, WILTON ROAD, WILLOW LANE, HAMPTON AVENUE, CLOS COED, MARNEL DRIVE, MANCOT ROYAL CLOSE, CROSSWAYS, MANCOT WAY, ASHFIELD CRESCENT, MAXWELL AVENUE, WENLOCK CRESCENT, SUNNYSIDE, DEINIOL'S ROAD, OAKLEY ROAD, LEACHES CLOSE, OAK COURT, ORCHARD CLOSE, WESTWAY AND MANCOT LANE, MANCOT) (20 mph Speed Limit and 20mph Zone) Order 2020

The Flintshire County Council (hereinafter referred to as "the Council") in exercise of its powers under Section 84 of the Road Traffic Regulation Act 1984 (hereinafter referred to as the "Act of 1984") and all other enabling powers and after consultation with the Chief Officer of Police in accordance with Part III of Schedule 9 to the Act of 1984, hereby makes the following Order:

- In this Order except where otherwise stated any reference in this Order to a numbered Article or Schedule is a reference to the Article or Schedule bearing that number in this Order
- 2. No person shall drive any motor vehicle at a speed exceeding 20 miles per hour on the length of roads specified in the Schedules to this Order.
- 3. The Interpretation Act 1978 shall apply for the interpretation of this Order as it applies for the interpretation of an Act of Parliament.
- 4. This Order shall come into operation on the 06th March 2020 and may be cited as The Flintshire County Council (Leaches Lane, Hawarden Way, Foxes Close, Earle's Crescent, Field View, Cottage Lane, The Paddock, Colliery Lane, Wilton Road, Willow Lane, Hampton Avenue, Clos Coed, Marnel Drive, Mancot Royal Close, Crossways, Mancot Way, Ashfield Crescent, Maxwell Avenue, Wenlock Crescent, Sunnyside, Deiniol's Road, Oakley Road, Leaches Close, Oak Court, Orchard Close, Westway and Mancot Lane, Mancot) (20 mph Speed Limit and 20 mph Speed Limit Zone) Order 2020

SCHEDULE 1 20MPH Speed Limit Zone

Leaches Lane: from its junction with B5129 Chester Road to 357 meters south west of the junction with Hawarden Way.

Hawarden Way: from its junction with Leaches Lane to 42 meters south west of the junction with Mancot Lane.

Foxes Close: From its junction with Leaches Lane, for its entire length.

Mancot Royal Close: For its entire length.

Field View: From its junction with Foxes Close, for its entire length.

Earle's Crescent: From its junction with Leaches Lane, for its entire length.

Mancot Lane: From its junction with B5129 Chester Road to its junction with

Hawarden Way.

Leaches Close: From its junction with Leaches Lane, for its entire length.

Oak Court: From its junction with Leaches Lane, for its entire length.

Colliery Lane: from its junction with Mancot Lane for a distance of 46 meters in a northwest direction.

Cottage Lane: from its junction with Mancot Lane for a distance of 34 meters in a northwest direction.

SCHEDULE 2 20MPH Speed Limit

Mancot Way: For its entire length.


Crossways: For its entire length.

Wilton Road: For its entire length.

Mancot Royal Close: For its entire length.

Maxwell Avenue: For its entire length.

Ashfield Crescent: For its entire length.



Orchard Close: For its entire length.

Wenlock Crescent: For its entire length.

The Paddock: For its entire length.

Willow Lane: For its entire length.

Marnel Drive: For its entire length.

Clos Coed: For its entire length.

Hampton Avenue: For its entire length.

Sunnyside: For its entire length.

Deiniol's Road: For its entire length.

Oakley Road: For its entire length.

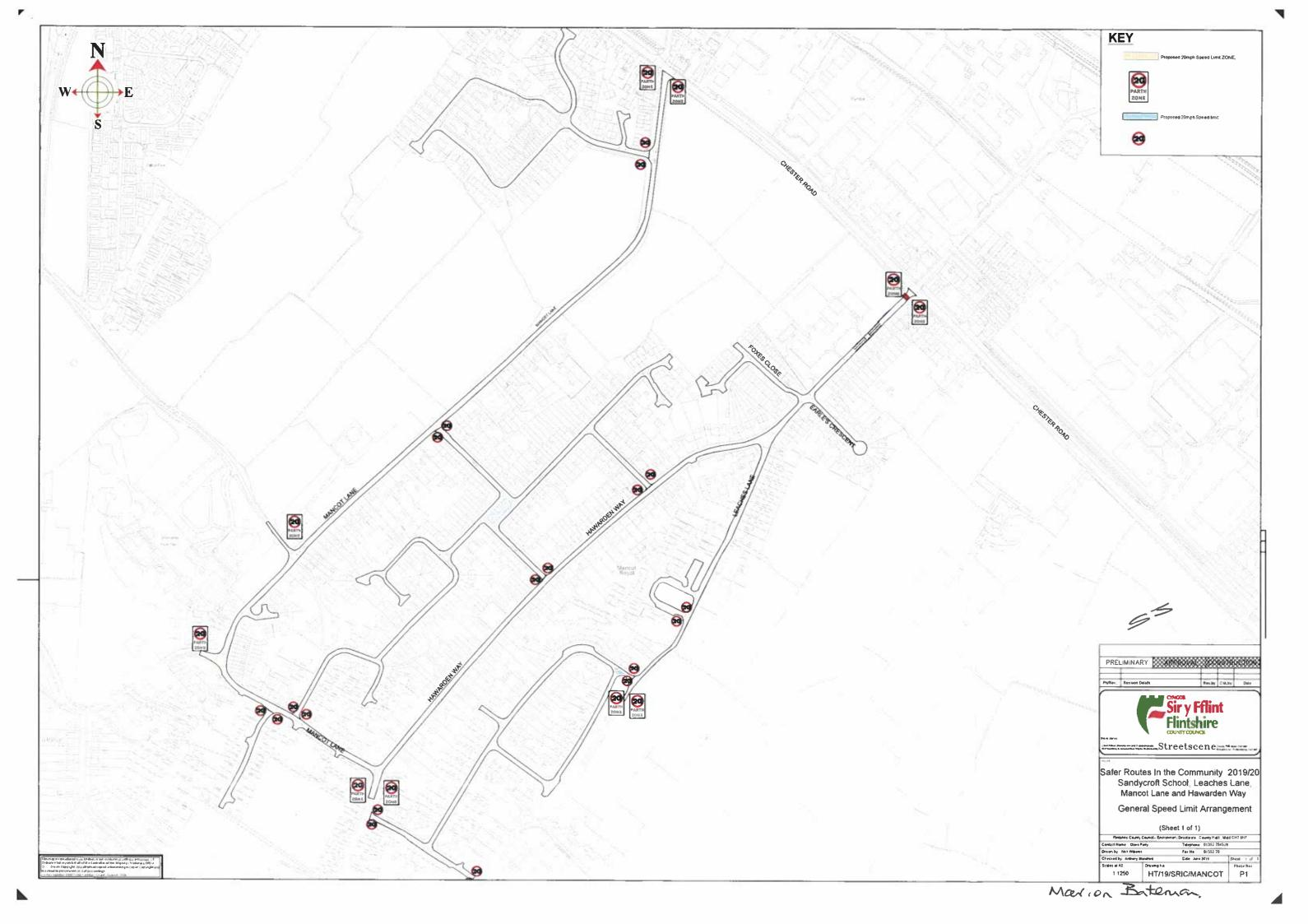
Westway: For its entire length.

THE COMMON SEAL of FLINTSHIRE COUNTY COUNCIL was hereunto affixed this 25th day of February 2020 in the presence of :-

CHAIR Marion Bateman.

LEGAL SERVICES MANAGER





THE FLINTSHIRE COUNTY COUNCIL

(KING GEORGE STREET, MOSTYN STREET, WOODLAND STREET,
WOODLAND CRESECENT, PLYMOUTH STREET, UNNAMED ROAD, VICTORIA
ROAD, ROWDEN STREET, BEACONSFIELD ROAD, KINGSWAY, ROWDEN
CRESCENT, VICTORIA CRESCENT, GLADSTONE STREET, GARDEN WAY,
QUEENSWAY, TALIESIN AVENUE, MILL VIEW ROAD, LLEWELYN STREET,
SHOTTON)

(20 mph Speed Limit and 20mph Speed Limit Zone) Order 2021

ORDER

as within

Stephen O Jones
Chief Officer (Streetscene & Transportation)
Flintshire County Council
County Hall
Mold
Flintshire
CH7 6NF

THE FLINTSHIRE COUNTY COUNCIL (KING GEORGE STREET, MOSTYN STREET, WOODLAND STREET, WOODLAND CRESECENT, PLYMOUTH STREET, UNNAMED ROAD, VICTORIA ROAD, ROWDEN STREET, BEACONSFIELD ROAD, KINGSWAY, ROWDEN CRESCENT, VICTORIA CRESCENT, GLADSTONE STREET, GARDEN WAY, QUEENSWAY, TALIESIN AVENUE, MILL VIEW ROAD, LLEWELYN STREET, SHOTTON)

(20 mph Speed Limit and 20mph Speed Limit Zone) Order 2021

The Flintshire County Council (hereinafter referred to as "the Council") in exercise of its powers under Section 84 of the Road Traffic Regulation Act 1984 (hereinafter referred to as the "Act of 1984") and all other enabling powers and after consultation with the Chief Officer of Police in accordance with Part III of Schedule 9 to the Act of 1984, hereby makes the following Order:

- In this Order except where otherwise stated any reference in this Order to a numbered Article or Schedule is a reference to the Article or Schedule bearing that number in this Order
- No person shall drive any motor vehicle at a speed exceeding 20 miles per hour on the length of roads specified in the Schedules to this Order and on Map Schedule M16 and M17.
- 2. The Interpretation Act 1978 shall apply for the interpretation of this Order as it applies for the interpretation of an Act of Parliament.
- 3. This Order shall come into operation on the 30th April 2021 and may be cited as The Flintshire County Council (KING GEORGE STREET, MOSTYN STREET, WOODLAND STREET, WOODLAND CRESECENT, PLYMOUTH STREET, UNNAMED ROAD, VICTORIA ROAD, ROWDEN STREET, BEACONSFIELD ROAD, KINGSWAY, ROWDEN CRESCENT, VICTORIA CRESCENT, GLADSTONE STREET, GARDEN WAY, QUEENSWAY, TALIESIN AVENUE, MILL VIEW ROAD, LLEWELYN STREET, SHOTTON) (20 mph Speed Limit and 20 mph Speed Limit Zone) Order 2021

SCHEDULE 1 20MPH Speed Limit Zone

King George Street: For its entire length

Mostyn Street: For its entire length

Woodland Street: For its entire length

Woodland Crescent: For its entire length

Plymouth Street: For its entire length

Unnamed road from its junction with Plymouth Street to its junction with Victoria Road: For its entire length

SCHEDULE 2 20MPH Speed Limit

Victoria Road: For its entire length

Rowden Street: For its entire length

Beaconsfield Road: For its entire length

Kingsway: For its entire length

Rowden Crescent: For its entire length

Victoria Crescent: For its entire length

Gladstone Street: For its entire length

Garden Way: For its entire length

Queensway: For its entire length

Taliesin Avenue: For its entire length

Mill View Road: For its entire length

Llewelyn Street: For its entire length

THE COMMON SEAL of FLINTSHIRE
COUNTY COUNCIL was hereunto affixed this
23rd day of March 2021 in the presence of :-

Marion Bateman.

CHAIR

LEGAL SERVICES MANAGER/ CHIEF OFFICER (GOVERNANCE)





THE FLINTSHIRE COUNTY COUNCIL

(CHURCH STREET, FEATHER STREET, MARKET SQUARE / Y FARCHNAD AND STATION FORECOURT, FLINT)

(20 mph Speed Limit and 20 mph Zone) Order 2020

ORDER

as within



Stephen O Jones
Chief Officer (Streetscene & Transportation)
Flintshire County Council
County Hall
Mold
Flintshire
CH7 6NF

THE FLINTSHIRE COUNTY COUNCIL

(CHURCH STREET, FEATHER STREET, MARKET SQUARE / Y FARCHNAD AND STATION FORECOURT, FLINT)

(20 mph Speed Limit and 20 mph Zone) Order 2020

The Flintshire County Council (hereinafter referred to as "the Council") in exercise of its powers under Section 84 of the Road Traffic Regulation Act 1984 (hereinafter referred to as the "Act of 1984") and all other enabling powers and after consultation with the Chief Officer of Police in accordance with Part III of Schedule 9 to the Act of 1984, hereby makes the following Order:

- 1. In this Order except where otherwise stated any reference in this Order to a numbered Article or Schedule is a reference to the Article or Schedule bearing that number in this Order
- 2. No person shall drive any motor vehicle at a speed exceeding 20 miles per hour on the length of roads specified in the Schedules to this Order.
- 3. The Interpretation Act 1978 shall apply for the interpretation of this Order as it applies for the interpretation of an Act of Parliament.
- 4. This Order shall come into operation on the 29th June 2020 and may be cited as The Flintshire County Council (Church Street, Feather Street and Market Square / Y Farchnad and Station Forecourt, Flint) (20 mph Speed Limit and 20mph Zone) Order 2020

SCHEDULE 1 20MPH Speed Limit

Feather Street: From its junction with the A548 Holywell Street for its entire length.

Market Square / Y Farchnad: From its junction with Evans Street to its junction with the A548 including the road between The Ship Public House and the Town Hall (also known as Market Square / Y Farchnad)

SCHEDULE 2 20MPH Zone Speed Limit

Church Street: From its junction with A548 to its junction with Chapel Street.

Station Forecourt: For its entire length.

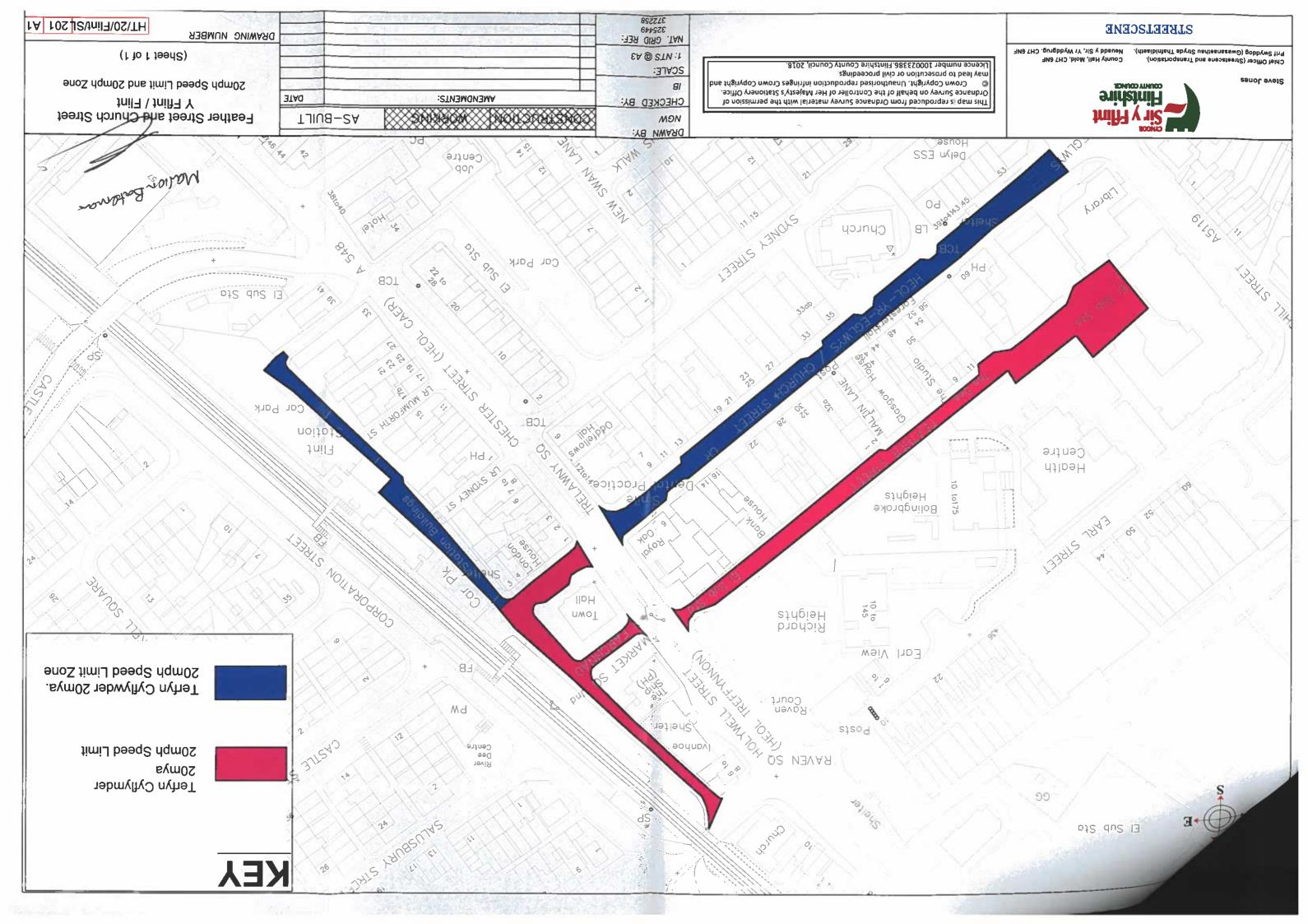
THE COMMON SEAL of FLINTSHIRE
COUNTY COUNCIL was hereunto affixed this 2nd
day of June 2020 in the presence of :-

Marion Bateman.

LEGAL SERVICES MANAGER







THE FLINTSHIRE COUNTY COUNCIL (York Road, Connah's Quay) (20 mph Speed Limit Zone) Order 2018

ORDER

as within



Steve Jones
Chief Officer (Streetscene & Transportation)
Flintshire County Council
County Hall
Mold
Flintshire
CH7 6NF

THE FLINTSHIRE COUNTY COUNCIL (York Road, Connah's Quay) (20 mph Speed Limit Zone) Order 2018

The Flintshire County Council (hereinafter referred to as "the Council") in exercise of its powers under Section 84 of the Road Traffic Regulation Act 1984 (hereinafter referred to as the "Act of 1984") and all other enabling powers and after consultation with the Chief Officer of Police in accordance with Part III of Schedule 9 to the Act of 1984, hereby makes the following Order:

- In this Order except where otherwise stated any reference in this Order to a numbered Article or Schedule is a reference to the Article or Schedule bearing that number in this Order
- 2. No person shall drive any motor vehicle at a speed exceeding 20 miles per hour on the length of roads specified in the Schedule to this Order.
- 3. The Interpretation Act 1978 shall apply for the interpretation of this Order as it applies for the interpretation of an Act of Parliament.
- This Order shall come into operation on the 9th March 2018 and may be cited as The Flintshire County Council (York Road, Connah's Quay) (20 mph Speed Limit Zone) Order 2018.

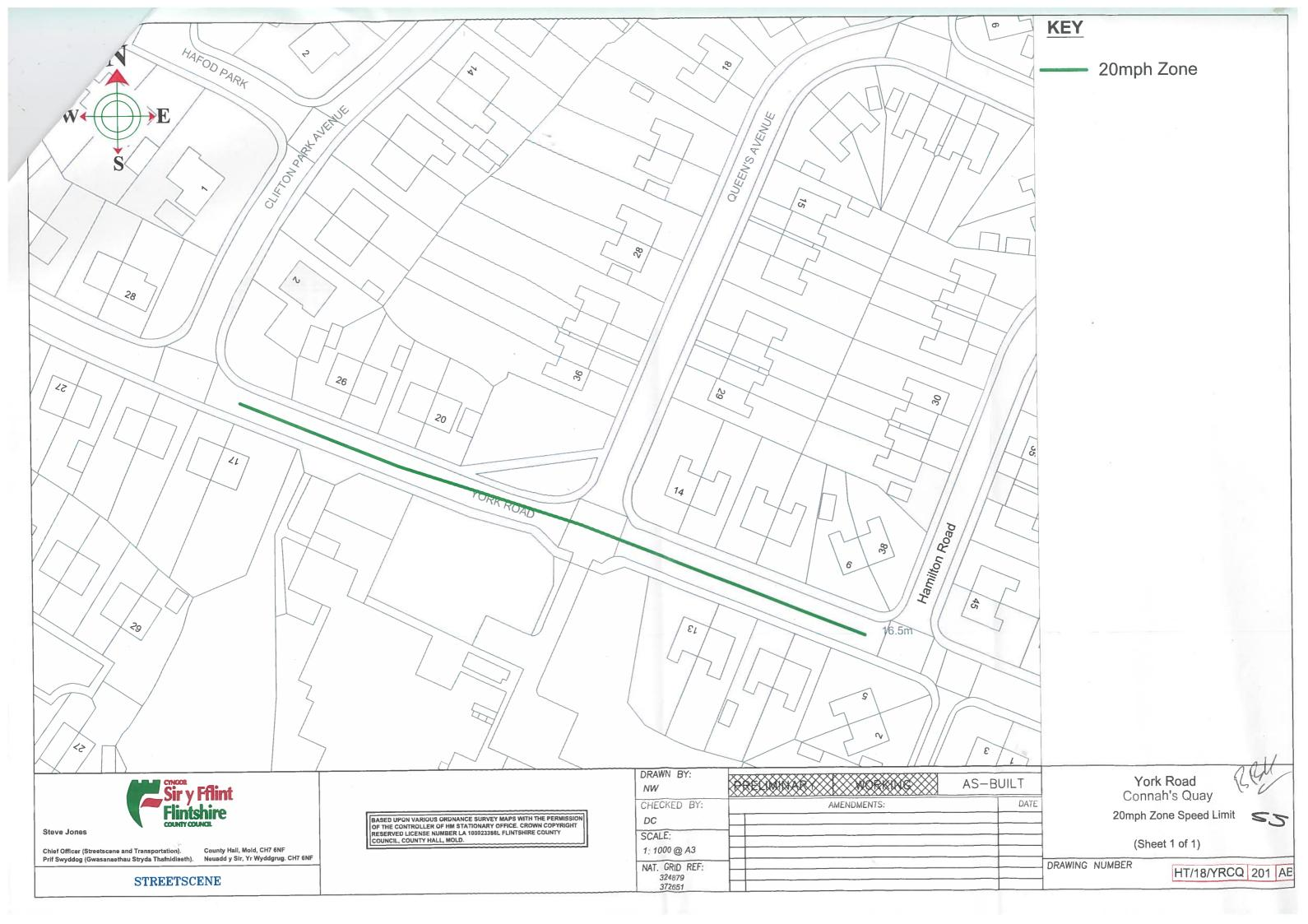
SCHEDULE 20MPH Speed Limit Zone

York Road: from a point 14 metres South East of its junction with Clifton Park Avenue, for a distance of 146 metres, in a South Easterly direction.

THE COMMON SEAL of FLINTSHIRE
COUNTY COUNCIL was hereunto affixed this 27th
day of February 2018 in the presence of :-

CHAIR

SENIOR SOLICITOR/CHIEF OFFICER (GOVERNANCE)



The Flintshire County Council (Grosvenor Street, Victoria Road, Alexandra Road and Gas Lane, Mold) (20mph Speed Limit Zone) Order 2018

ORDER

as within



Steve Jones
Chief Officer (Streetscene and Transportation)
Flintshire County Council
County Hall
Mold
Flintshire
CH7 6NF

The Flintshire County Council (Grosvenor Street, Victoria Road, Alexandra Road and Gas Lane, Mold) (20mph Speed Limit Zone) Order 2018

The Flintshire County Council (hereinafter referred to as "the Council") in exercise of its powers under Section 84 of the Road Traffic Regulation Act 1984 (hereinafter referred to as the "Act of 1984") and all other enabling powers and after consultation with the Chief Officer of Police in accordance with Part III of Schedule 9 to the Act of 1984, hereby makes the following Order:

- 1. In this Order except where otherwise stated any reference in this Order to a numbered Article or Schedule is a reference to the Article or Schedule bearing that number in this Order.
- 2. No person shall drive any motor vehicle at a speed exceeding 20 miles per hour on the length of roads specified in the Schedule to this Order.
- 3. The Interpretation Act 1978 shall apply for the interpretation of this Order as it applies for the interpretation of an Act of Parliament.
- This Order shall come into operation on the 13th April 2018 and may be cited as The Flintshire County Council (Grosvenor Street, Victoria Road, Alexandra Road and Gas Lane, Mold) (20mph Speed Limit Zone) Order 2018

SCHEDULE 20mph Speed Limit Zone

Grosvenor Street: From its junction with Wrexham Street, for a distance of 195 metres in a North easterly direction.

Victoria Road: From its junction with Grosvenor Street, for its entire length.

Alexandra Road: From its junction with Gas Lane, for a distance of 220 metres, in a North Easterly direction.

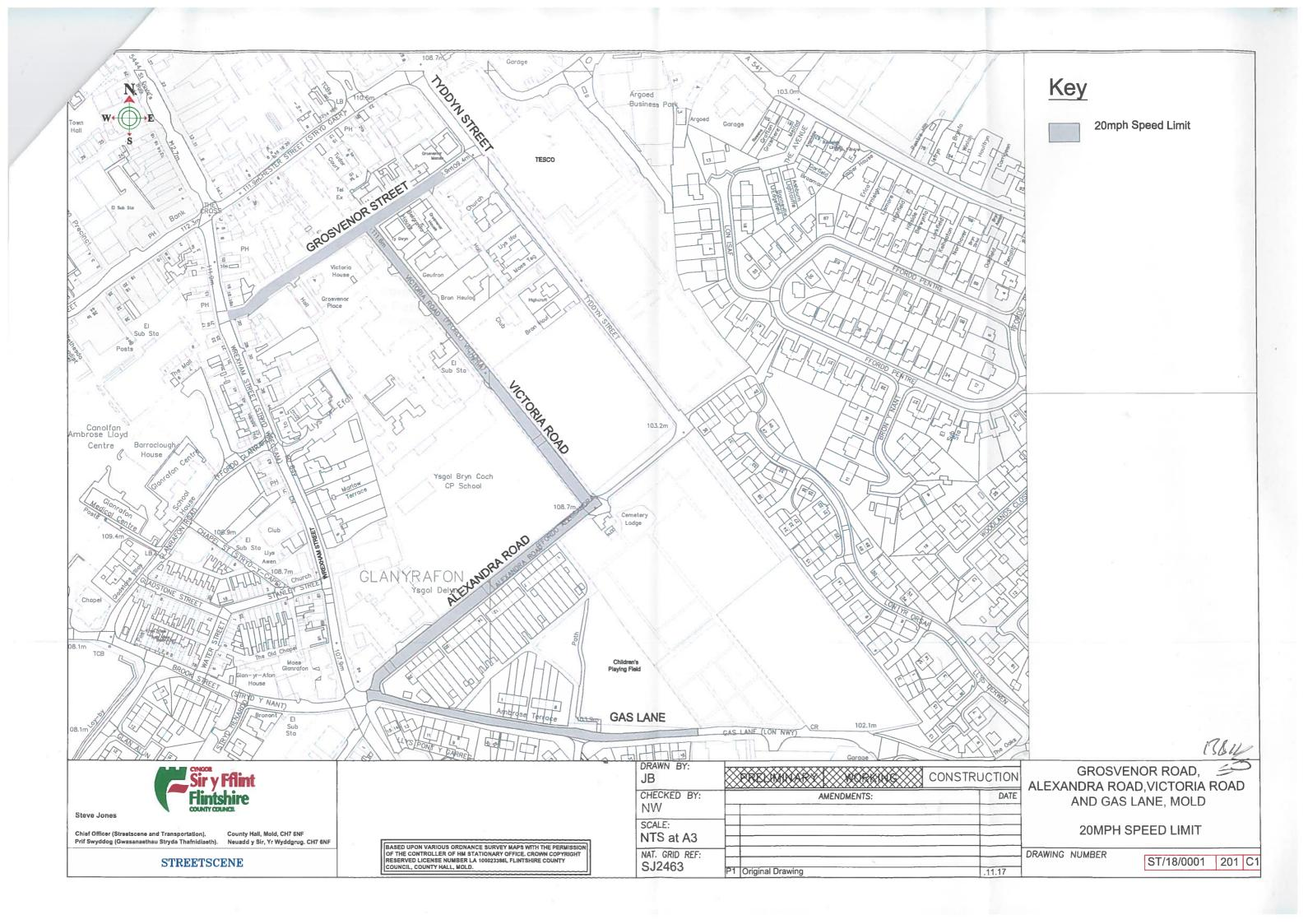
Gas Lane: From its junction with Wrexham Street, for a distance of 253 metres, in an Easterly direction.

THE COMMON SEAL of FLINTSHIRE COUNTY COUNCIL was hereunto affixed this day of 20th day of March 2018 in the presence of :-

AB low/

CHAIR

SENIOR SOLICITOR/CHIEF OFFICER (GOVERNANCE)



THE FLINTSHIRE COUNTY COUNCIL (BROUGHTON HALL ROAD, CHURCH ROAD, CLEDWEN ROAD AND CADNANT COURT, BROUGHTON) (20 mph Speed Limit Zone) Order 2019

ORDER

as within

Stephen O Jones
Chief Officer (Streetscene & Transportation)
Flintshire County Council
County Hall
Mold
Flintshire
CH7 6NF

THE FLINTSHIRE COUNTY COUNCIL (BROUGHTON HALL ROAD, CHURCH ROAD, CLEDWEN ROAD AND CADNANT COURT, BROUGHTON) (20 mph Speed Limit Zone) Order 2010

(20 mph Speed Limit Zone) Order 2019

The Flintshire County Council (hereinafter referred to as "the Council") in exercise of its powers under Section 84 of the Road Traffic Regulation Act 1984 (hereinafter referred to as the "Act of 1984") and all other enabling powers and after consultation with the Chief Officer of Police in accordance with Part III of Schedule 9 to the Act of 1984, hereby makes the following Order:

- 1. In this Order except where otherwise stated any reference in this Order to a numbered Article or Schedule is a reference to the Article or Schedule bearing that number in this Order
- 2. No person shall drive any motor vehicle at a speed exceeding 20 miles per hour on the length of roads specified in the Schedule to this Order.
- 3. The Interpretation Act 1978 shall apply for the interpretation of this Order as it applies for the interpretation of an Act of Parliament.
- 4. This Order shall come into operation on the 8th March 2019 and may be cited as The Flintshire County Council (Broughton Hall Road and Church Road, Broughton) (20 mph Speed Limit Zone) Order 2019

SCHEDULE 20MPH Speed Limit Zone

17466

Broughton Hall Road: from its junction with A5104 Main Road for its entire length.

Church Road: from its junction with A5104 Chester Road for its entire length.

Cledwen Road: From its junction with Broughton Hall Road, for its entire length.

Cadnant Court: From its junction with Cledwen Road, for its entire length.

THE COMMON SEAL of FLINTSHIRE

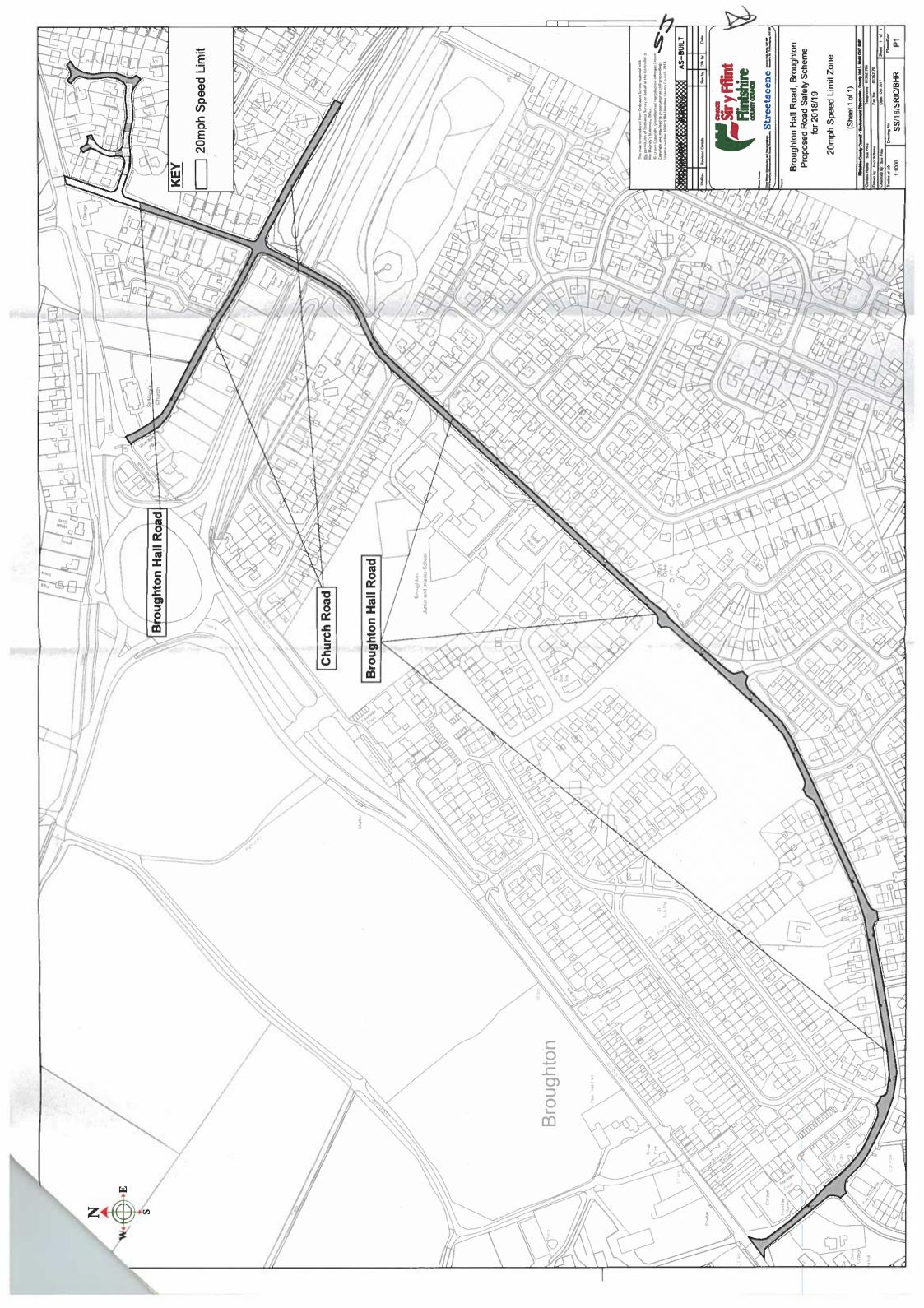
COUNTY COUNCIL was hereunto affixed this 12th

day of February 2019 in the presence of :-

CHAIR '

LEGAL SERVICES MANAGER

CHIEF OFFICER (GOVERNANCE)



en Br

The Flintshire County Council (B5101 Llanfynydd) (20mph Speed Limit) Order 2015

ORDER

as within

Steve Jones
Chief Officer (Streetscene)
Flintshire County Council
County Hall
Mold
Flintshire
MD/T470312

The Flintshire County Council (B5101 Llanfynydd) (20mph Speed Limit) Order 2015

The Flintshire County Council (hereinafter referred to as "the Council") in exercise of its powers under Section 84 of the Road Traffic Regulation Act 1984 (hereinafter referred to as the "Act of 1984") and all other enabling powers and after consultation with the Chief Officer of Police in accordance with Part III of Schedule 9 to the Act of 1984, hereby makes the following Orders:

- 1. In this Order except where otherwise stated any reference in this Order to a numbered Article or Schedule is a reference to the Article or Schedule bearing that number in this Order
- 2. No person shall drive any motor vehicle at a speed exceeding 20 miles per hour on the lengths of roads specified in the Schedule to this Order.
- 3. The Interpretation Act 1978 shall apply for the interpretation of this Order as it applies for the interpretation of an Act of Parliament.
- 4. This Order shall come into operation on the 14th December 2015 and may be cited as The Flintshire County Council (B5101 Llanfynydd) (20 mph Speed Limit) Order 2015.

SCHEDULE 20MPH Speed Limit

B5101 Llanfynydd: From a point 176 metres east of the Post Office, to a point 110 metres west of the post office.

THE COMMON SEAL of FLINTSHIRE

COUNTY COUNCIL was hereunto affixed this 8th
day of December 2015 in the presence of :
)

CHAIR

STOOM SOLICITORICHIEF

SENIOR SOLICITOR/CHIEF OFFICER (GOVERNANCE)



THE FLINTSHIRE COUNTY COUNCIL
(VARIOUS ROADS WITHIN BUCKLEY, MYNYDD ISA, DRURY, NEW BRIGHTON,
BURNTWOOD, BRYN Y BAAL AND ALLTAMI, FLINTSHIRE)
(20 mph Speed Limit) Order 2022

ORDER

as within

Katie Wilby
Chief Officer (Streetscene & Transportation)
Flintshire County Council
County Hall
Mold
Flintshire
CH7 6NF

THE FLINTSHIRE COUNTY COUNCIL (VARIOUS ROADS WITHIN BUCKLEY, MYNYDD ISA, DRURY, NEW BRIGHTON, BURNTWOOD, BRYN Y BAAL AND ALLTAMI) (20 mph Speed Limit) Order 2022

The Flintshire County Council (hereinafter referred to as "the Council") in exercise of its powers under Section 84 of the Road Traffic Regulation Act 1984 (hereinafter referred to as the "Act of 1984") and all other enabling powers and after consultation with the Chief Officer of Police in accordance with Part III of Schedule 9 to the Act of 1984, hereby makes the following Order:

- 1. In this Order except where otherwise stated any reference in this Order to a numbered Article or Schedule is a reference to the Article or Schedule bearing that number in this Order
- 2. No person shall drive any motor vehicle at a speed exceeding 20 miles per hour on the length of roads specified in the Schedules to this Order and on Map Schedules J11, J12, J13, K11, K12, K13, L11, L12 and L13.
- 3. The Interpretation Act 1978 shall apply for the interpretation of this Order as it applies for the interpretation of an Act of Parliament.
- 4. This Order shall come into operation on the 28th February 2022 and may be cited as The Flintshire County Council (VARIOUS ROADS WITHIN BUCKLEY, MYNYDD ISA, DRURY, NEW BRIGHTON, BURNTWOOD, BRYN Y BAAL AND ALLTAMI) (20 mph Speed Limit) Order 2022.

SCHEDULE 1 20MPH Speed Limit Buckley

ABERLLANERCH DRIVE:-	For its entire length
ACCESS ROAD OFF PADESWOOD ROAD NORTH:-	For its entire length
ACCESS ROAD TO BUCKLEY MEDICAL CENTRE:-	For its entire length
ACCESS ROAD TO ELFED HIGH SCHOOL:-	For its entire length
ACORN CLOSE:-	For its entire length
AINSDALE CLOSE:-	For its entire length
ALEXANDRA COURT:-	For its entire length
ALYN ROAD:-	For its entire length
ARGOED ROAD:-	For its entire length
ASH DRIVE:-	For its entire length
AVONDALE ROAD:-	For its entire length
B5127 LIVERPOOL ROAD: From its junction with the A549, to a p	oint 42 metres south
west of its junction with Alltami road	
B5127 MILL LANE:-	For its entire length
BANK ROW:-	For its entire length
BEAUMARIS CLOSE:-	For its entire length
BECKETTS LANE:-	For its entire length
BEECHTREE ROAD:-	For its entire length

BELMONT CRESCENT:-For its entire length **BELMONT WAY:-**For its entire length **BELMONT ROAD:-**For its entire length **BENTLEY AVENUE:-**For its entire length **BERWYN CLOSE:-**For its entire length **BILBERRY GROVE:-**For its entire length **BIRCH CLOSE:-**For its entire length **BIRKDALE AVENUE:-**For its entire length **BISTRE AVENUE:-**For its entire length **BISTRE CLOSE:-**For its entire length **BOD OFFA DRIVE:-**For its entire length **BOUNDARY ROW:-**For its entire length **BRAMBLE CLOSE:-**For its entire length **BRIAR DRIVE:-**For its entire length **BRICKBARN CLOSE:-**For its entire length **BRICKFIELDS:-**For its entire length **BRINDLE CLOSE:-**For its entire length **BROOKHILL CLOSE:-**For its entire length **BROOKHILL WAY:-**For its entire length **BRYN AWELON:-**For its entire length **BRYN MAWR:** For its entire length **BRYNWOOD DRIVE:-**For its entire length **BUTTERLEY DRIVE:-**For its entire length C105:-For its entire length C110:-For its entire length C195:-For its entire length **CAERPHILLY ROAD:-**For its entire length **CATHERALL AVENUE:-**For its entire length **CEDAR CLOSE:-**For its entire length CHESHIRE LANE:-For its entire length CHURCH CLOSE:-For its entire length CHURCH ROAD SERVICE ROAD FROM PROPERTIES 15 TO 45:-For its entire length CHURCH ROAD SERVICE ROAD FROM PROPERTIES 92 TO 110:-For its entire length **CHURCH VIEW:-**For its entire length **CLAYTON ROAD:-**For its entire length **CLOS Y CAPEL:-**For its entire length **CLWYD GROVE:-**For its entire length **COLLIERS WAY:-**For its entire length **CONNISTON DRIVE:-**For its entire length **CONWAY AVENUE:-**For its entire length **COPPAFIELD CLOSE:-**For its entire length **COTTAGE GARDENS:-**For its entire length **CRICCIETH CLOSE:-**For its entire length **CROMWELL AVENUE:-**For its entire length **CWRT BRENIG:-**For its entire length DAISY HILL ROAD:-For its entire length DALESIDE:-For its entire length **DAWN CLOSE:-**For its entire length

DEGANWY CLOSE:-For its entire length **DELAMERE AVENUE:-**For its entire length **DENBIGH CLOSE:-**For its entire length **DERW NEWYDD:-**For its entire length **DUFFRYN CLOSE:-**For its entire length **DUKES FIELD DRIVE:-**For its entire length **DUKESFIELD CLOSE:-**For its entire length **EGLWYS CLOSE:-**For its entire length **ELFED DRIVE:-**For its entire length **ELM GROVE:-**For its entire length **ETNA COURT:-**For its entire length **ETNA ROAD:-**For its entire length **EWLOE HEATH:-**For its entire length

From its junction with Liverpool Road, to a point 19 metres **EWLOE PLACE:-**

For its entire length

For its entire length

north west of Ewloe Heath

FARM CLOSE:-For its entire length **FARM ROAD:-**For its entire length FFORDD DOL GWYN:-For its entire length FFORDD Y BRENIN:-For its entire length FIELD FARM LANE:-For its entire length FIELD FARM ROAD:-For its entire length **FOREST WALK:-**For its entire length **FOREST CLOSE:-**For its entire length FRASER DRIVE:-For its entire length **GRANGE MOUNT COURT:-**For its entire length **GRASMERE CRESCENT:-**For its entire length **GROSVENOR DRIVE:-**For its entire length **GWEL Y MYNYDD:-**For its entire length HANCOCKS LANE:-For its entire length HANMER CLOSE:-For its entire length HANSON DRIVE:-For its entire length HARLECH CLOSE:-For its entire length HAWKESBURY ROAD:-For its entire length **HAWTHORNE AVENUE:-**For its entire length **HEATHLAND CLOSE:-**For its entire length HERITAGE DRIVE:-For its entire length **HEWITTS LANE:-**For its entire length HIBBERTS COURTYARD:-For its entire length **HIGHER COMMON CLOSE:-**For its entire length **HIGHER COMMON ROAD:-**For its entire length HIGHER COMMON WAY:-For its entire length **HIGHFIELD DRIVE:-**For its entire length HILLARY GROVE:-For its entire length HILLSIDE CRESCENT:-For its entire length **HILLSVIEW ROAD:-**For its entire length **HOLLY CLOSE:-**For its entire length

HOLMLEIGH CLOSE:-

HOPE VIEW COURT:-

HORNBEAM AVENUE:-For its entire length JACOBEAN WAY:-For its entire length JUBILEE COURT:-For its entire length KILN CLOSE:-For its entire length **KNOWLE HILL CLOSE:-**For its entire length **KNOWLE LANE:-**For its entire length LAKESIDE CLOSE:-For its entire length **LAMBS LANE:-**For its entire length LAMBS POTTERY COURT:-For its entire length LANGDALE AVENUE:-For its entire length LANGFORD CRESCENT:-For its entire length For its entire length LAUREL DRIVE:-**LEA DRIVE:-**For its entire length LEESWOOD ROAD:-For its entire length **LEXHAM GREEN CLOSE:-**For its entire length LINDERICK AVENUE:-For its entire length LINK ROAD BETWEEN 143 AND 145 BRYN AWELON:-For its entire length LINK ROAD FROM BRYN AWELON TO PEN Y MAES:-For its entire length LINTHORPE CLOSE:-For its entire length LINTHORPE GARDENS:-For its entire length LINTHORPE ROAD:-For its entire length **LLWYN LLUS:-**For its entire length LLYS BERLLAN:-For its entire length LLYS HAMPSON:-For its entire length LLYS MAI:-For its entire length For its entire length LLYS TY COED:-LYME GROVE:-For its entire length **MAELOR CLOSE:-**For its entire length MANOR DRIVE:-For its entire length MAPLE GROVE:-For its entire length MARBURY AVENUE:-For its entire length **MAXWELL CLOSE:-**For its entire length **MAYFIELD DRIVE:-**For its entire length **MEGS LANE:-**For its entire length MELBOURNE ROAD:-For its entire length MIDDLE COMMON LANE:-For its entire length **MILLSTONE COURT:-**For its entire length **MINERS WAY:-**For its entire length **MOEL VIEW ROAD:-**For its entire length **MOLD ROAD:-**For its entire length MOLD ROAD SERVICE ROAD OFF BOD OFFA DRIVE:-For its entire length **MONZA CLOSE:-**For its entire length **MOOREFIELDS:-**For its entire length **MOUNTAIN CLOSE:-**For its entire length MUIRFIELD ROAD:-For its entire length **MYRTLE ROAD:-**For its entire length NANT GLYN:-For its entire length NANT MAWR COURT:-For its entire length

NANT MAWR CRESCENT:-For its entire length NANT MAWR ROAD:-For its entire length **NANT VIEW COURT:-**For its entire length **NEW MOUNT:-**For its entire length **NEWTHORN PLACE:-**For its entire length OAK DRIVE:-For its entire length OAK TREE CLOSE:-For its entire length OAKFIELD ROAD:-For its entire length **OCHRY WAEN:-**For its entire length OLD BANK LANE:-For its entire length **OLD BRUNSWICK:-**For its entire length ORCHARD CLOSE:-For its entire length OVERLEIGH DRIVE:-For its entire length **OVERTON CLOSE:-**For its entire length PADESWOOD COURT:-For its entire length PADESWOOD ROAD NORTH:- For its entire length

PADESWOOD ROAD SOUTH: From its junction with Precinct Way, to a point 87 metres

For its entire length

south of its junction with Megs Lane.

PANT Y FOWNOG DRIVE: For its entire length PARK ROAD:-For its entire length PARK WALK:-For its entire length PARKSIDE:-For its entire length PEMBA DRIVE:-For its entire length **PEN Y MAES:-**For its entire length **PENLEY ROAD:-**For its entire length PENTRE LANE:-For its entire length **POTTERS WAY:-**For its entire length POTTERSWHEEL CLOSE:-For its entire length POWELL ROAD:-For its entire length POWYS CLOSE:-For its entire length PREN HILL:-For its entire length PRINCE OF WALES COURT:-For its entire length PRINCESS AVENUE:-For its entire length PRINCESS COURT:-For its entire length QUARRY BANK:-For its entire length QUEENS DRIVE:-For its entire length **RED ROAD:-**For its entire length RHODFA PALIN:-For its entire length RHUDDLAN ROAD:-For its entire length **ROMAN WAY:-**For its entire length **ROWAN CLOSE:-**For its entire length **RUSTIC CLOSE:-**For its entire length **RUTHIN CLOSE:-**For its entire length RYDAL DRIVE:-For its entire length SELSDON CLOSE:-For its entire length SILVERSTONE DRIVE:-For its entire length SOUTH FIELDS CLOSE:-For its entire length **SOUTH VIEW:-**

SOUTHSIDE:-**SPON GREEN:-**SPRINGFIELD DRIVE:-ST ANDREWS DRIVE:-ST DAVIDS CLOSE:-ST JOHNS CLOSE:-ST MELLORS ROAD:-STANLEY ESTATE:-STANLEY ROAD:-**SUNNINGDALE:-SWAIN AVENUE:-TABERNACLE STREET:-**TAN Y BRYN:-**TERRACOTTA WAY:-TERRIG CRESCENT:-**THE BRACKENS:-THE HOLLIES:-THE OLD HALL:-THE PRECINCT WAY:-THE SIDINGS:-**TILERS CLOSE:-**TRAM LANE:-TRAM ROAD:-TRYFAN COURT:-**ULLSWATER ROAD:-UNADOPTED ACCESS OFF KNOWLE LANE: UNADOPTED ACCESS TO ROSE MOUNT:-UNADOPTED ACCESS TO SOMMERFIELD:-VICTORIA AVENUE:-VICTORIA COURT:-VICTORIA ROAD:-WATTS COURT:-WELL STREET:-WENTWORTH CLOSE:-WEST COURT:-WEST VIEW:-**WESTBOURNE CRESCENT:-**WESTBROOK DRIVE:-WESTBURY DRIVE:-**WHEATLEY COURT:-**WILKINSON COURT:-**WILLOW CLOSE:-WILLOW GROVE:-

WINDMILL CLOSE:

WINDMILL ROAD:

For its entire length For its entire length

SCHEDULE 2 20MPH Speed Limit Mynydd Isa

ASH GROVE: - For its entire length For its entire length

ACCESS TO INFANTS SCHOOL OFF

BEECH GROVE: - For its entire length BRON YR EGLWYS: - For its entire length BRYAN GROVE: - For its entire length BRYN CLWYD: - For its entire length BRYN DERWEN: - For its entire length BRYN OFFA: - For its entire length

BRYN Y BAAL ROAD:- From Chambers Lane, to a point 53 metres from its

junction with Yr Ydlan in a North Westerly direction.

BOD OFFA LANE: C114: CARTON ROAD: For its entire length
For its entire length
For its entire length

CHAMBERS LANE:- From a point 39 metres South of Mercia

drive to Bryn-y-Baal Road

CLWYD AVENUE: COLLIERS LANE: CRUD Y GWYNT: CWM CLOSE: EAST CLOSE: ELLESMERE ROAD: For its entire length
For its entire length
For its entire length
For its entire length

ELLESMERE ROAD: - For its entire length

ELM WALK: - For its entire length

ENGLEFIELD CRESCENT: - For its entire length

ERW FACH: -For its entire length **ERW GOED: -**For its entire length FFORDD BRIGOG:-For its entire length FFORDD FER:-For its entire length FFORDD OFFA: -For its entire length **GARDD EIRLYS: -**For its entire length **GRAYS ROAD:-**For its entire length **HIGHFIELD AVENUE:-**For its entire length LLWYN DERW: -For its entire length

LLYS ARGOED:
LLYS DEDWYDD:
LLYS FAMMAU:
LLYS WYLFA:
MERCIA DRIVE:
MOEL GANOL:
MOEL GRON:
For its entire length

MOEL VIEW ROAD: - For its entire length

MOLD ROAD SERVICE ROAD OFF

WYLFA AVENUE: - For its entire length

MOLD ROAD SERVICE ROAD OFF ALYNDALE AVENUE: For its entire length MOLD ROAD SERVICE ROAD OFF MERCIA DRIVE: -For its entire length MOLD ROAD SERVICE ROAD OFF PARK AVENUE: -For its entire length **MOUNT CLOSE: -**For its entire length **MOUNTAIN VIEW AVENUE: -**For its entire length OVERDALE AVENUE: -For its entire length PEN Y LON: -For its entire length PEN Y MAES: -For its entire length PINE GROVE: -For its entire length **PREN AVENUE: -**For its entire length **ROSE LANE: -**For its entire length THE CEDARS: -For its entire length TIR WAT: -For its entire length TREM AFON: -For its entire length **UWCH Y NANT:-**For its entire length **VALE DRIVE:-**For its entire length **WATS DYKE AVENUE: -**For its entire length **WEST VIEW DRIVE: -**For its entire length **WYLFA AVENUE: -**For its entire length

SCHEDULE 3 20MPH Speed Limit New Brighton

ARGOED VIEW: -For its entire length For its entire length **ARGOED AVENUE: -CLWYD CRESCENT: -**For its entire length **EAST VIEW: -**For its entire length **GOSMORE ROAD: -**For its entire length **HAZEL GROVE: -**For its entire length LINDUM CLOSE: -For its entire length **MOEL FAMMAU ROAD: -**For its entire length **MOOR CROFT: -**For its entire length OAKFIELDS: -For its entire length

SCHEDULE 4 20MPH Speed Limit Alltami

FFORDD BRANNAN: FFORDD ROWLANDS: CWRT RIGBY: CWRT NUTTALL: -

For its entire length For its entire length For its entire length For its entire length LON PRITCHARD:
DAVIESS COTTAGES UNADOPTED ACCESS:
BRYN ROAD:
For its entire length

SCHEDULE 5 20MPH Speed Limit Burntwood

DINGHOUSE PRIVATE ROAD:
DINGHOUSE WOOD:
DAULWYN ROAD:
PEN Y COED ROAD:
WOODCROFT:
C136:
WOODSIDE CLOSE:
For its entire length

SCHEDULE 6 20MPH Speed Limit Drury

For its entire length

ACCESS ROAD TO PROPERTIES 112 TO For its entire length 126 DRURY LANE: -**BANK LANE: -**For its entire length **BEECH ROAD: -**For its entire length **BURNTWOOD COURT: -**For its entire length **BUNGALOW ACCESS ROAD OFF** CLYDESDALE ROAD: -For its entire length FAIRFIELD ROAD: -For its entire length **GLYNNE ARMS CLOSE: -**For its entire length **HAWARDEN DRIVE: -**For its entire length LAKE COURT: -For its entire length **MORNINGTON CRESCENT: -**For its entire length **MEADOW AVENUE: -**For its entire length **MOUNT PLEASANT ROAD: -**For its entire length **NEWTON DRIVE: -**For its entire length OAKWOOD GROVE: -For its entire length PINEWOOD ROAD: -For its entire length PARK VIEW: -For its entire length ROSEWOOD GROVE: -For its entire length SILVERDALE AVENUE: -For its entire length THE BRAMBLES: -For its entire length

WAVERLEY DRIVE: -

SCHEDULE 7 20MPH Speed Limit Bryn Y Baal

ACCESS TO ARGOED HIGH SCHOOL OFF

SNOWDEN AVENUE: -

ALWEN AVENUE: -)

ARAN CLOSE: -

BERWYN CLOSE: -

BRYN ROAD SERVICE ROAD OFF LLEWELYN DRIVE: -

BRYN ROAD: -

BRYN Y BAAL ROAD: -

BRYN DERW FARM ACCESS LOOP: -

C114: -

CANOL Y BRYN: -

CHERRY DRIVE: -

CLEDWEN DRIVE: -

CLOS BRYN LLYN: -

CWRT LON FAMAU: -

DAFYDD CLOSE: -

DWYFOR AVENUE: -

ELWY CLOSE: -

FFORDD BRENIG: -

FFORDD BRYN GWYNANT: -

FFORDD OGWEN: -

HEOL FAMMAU: -

HILL VIEW: -

ISSA FARM COURTYARD:-

LLEWELYN DRIVE: -

LLWYNON CLOSE: -

LLYS Y GRAIG: -

LLYS GWYNANT: -

LLYS PENGARTH: -

MOELWYN CLOSE: -

PARC ISSA: -

PARK AVENUE: -

PEN Y GARREG CLOSE: -

ROCKCLIFFE: -

SNOWDON AVENUE: -

YR YDLAN: -

For its entire length

For its entire length For its entire length

For its entire length

For its entire length

For its entire length

For its entire length

For its entire length

For its entire length

For its entire length

For its entire length

THE COMMON SEAL of FLINTSHIRE

COUNTY COUNCIL was hereunto affixed this 19th

day of January 2022 in the presence of :-

CHAIR

LEGAL SERVICES MANAGER

CHIEF OFFICER (GOVERNANCE)



THE FLINTSHIRE COUNTY COUNCIL VARIOUS ROADS IN BUCKLEY, MYNYDD ISA, NEW BRIGHTON, ALLTAMI, DRURY, BRYN Y BAAL AND BURNTWOOD (VARIOUS ROADS) (20MPH, 30MPH, 40MPH, 50MPH AND NATIONAL SPEED LIMITS. RESTRICTED AND DERESTRICTED ROADS)

(AMENDMENT NO. 01) ORDER 2022

Katie Wilby,
Chief Officer (Streetscene & Transportation),
County Hall,
Mold,
Flintshire,
CH7 6NF

THE FLINTSHIRE COUNTY COUNCIL

VARIOUS ROADS IN BUCKLEY, MYNYDD ISA, NEW BRIGHTON, ALLTAMI, DRURY, BRYN Y BAAL AND BURNTWOOD

(VARIOUS ROADS) (20MPH, 30MPH, 40MPH, 50MPH AND NATIONAL SPEED LIMITS.

RESTRICTED AND DERESTRICTED ROADS)

(AMENDMENT NO. 01) ORDER 2022

The Flintshire County Council (hereinafter referred to as "the Council") in exercise of its powers under Section 84 and Part IV of Schedule 9 to the Road Traffic Regulation Act 1984 (hereinafter referred to as the "Act of 1984") and all other enabling powers and after consultation with the Chief Officer of Police in accordance with Part III of Schedule 9 to the Act of 1984, hereby makes the following Order:

SECTION 1 - PRELIMINARY

Citation and commencement

 This Order shall come into operation on the 28th February 2022 and may be cited as (THE FLINTSHIRE COUNTY COUNCIL VARIOUS ROADS IN BUCKLEY, MYNYDD ISA, NEW BRIGHTON, ALLTAMI, DRURY, BRYN Y BAAL AND BURNTWOOD. (VARIOUS ROADS) (20MPH, 30MPH, 40MPH, 50MPH AND NATIONAL SPEED LIMITS. RESTRICTED AND DERESTRICTED ROADS) (AMENDMENT NO. 01) ORDER 2022.

General Provisions

- 2. The Interpretation Act 1978 shall apply for the interpretation of this Order as it applies for the interpretation of an Act of Parliament.
- 3. In this Order, except where otherwise stated, any reference to a numbered Article or to the Schedule is a reference to the Article bearing that number and to the Schedule in this Order.
- No person shall drive any motor vehicle at a speed exceeding 20 miles per hour on the roads specified in the Schedules to this Order.
- 5. With effect from the date set out in Article 1 above, Map Schedules J11, J12, J13, K10, K11, K12, K13, L11, L12, L13, L14 and M12, Sheet Revision No: 2 which are

incorporated in this Order, replaces Map Schedule J11, J12, J13, K10, K11, K12, K13, L11, L12, L13, L14 and M12, Sheet Revision 1, in The Flintshire County Council (Various Roads) (20mph, 30mph, 40mph, 50mph and National Speed Limits. Restricted and Derestricted Roads) Order 2021, in respect of the roads specified in the Schedules to this Order.

SCHEDULE 1 20 MPH BUCKLEY

Road Name	Map Schedule	Sheet Revision
B5127 Liverpool Road	K12	2 (which revokes revision Sheet 1 from the 2021 Order)
	L12	2 (which revokes revision Sheet 1 from the 2021 Order)
	L13	2 (which revokes revision Sheet 1 from the 2021 Order)
	L14	2 (which revokes revision Sheet 1 from the 2021 Order)
B5128 Church Road	L11	2 (which revokes revision Sheet 1 from the 2021 Order)
	L12	
The Willow	K13	2 (which revokes revision Sheet 1 from the 2021 Order)
Coppa View	L11	2 (which revokes revision Sheet 1 from the 2021 Order)
Jubileė Road	L11	2 (which revokes revision Sheet 1 from the 2021 Order)
	K11	2 (which revokes revision Sheet 1 from the 2021 Order)
Bannel Lane	L11	2 (which revokes revision Sheet 1 from the 2021 Order)
Drury New Road	L11	2 (which revokes revision Sheet 1 from the 2021 Order)
	L12	2 (which revokes revision Sheet 1 from the 2021 Order)
Standard Road	L12	2 (which revokes revision Sheet 1 from the 2021 Order)
	L13	2 (which revokes revision Sheet 1 from the 2021 Order)
Globe Way	L13	2 (which revokes revision Sheet 1 from the 2021 Order)
Brook Street	L11	2 (which revokes revision Sheet 1 from the 2021 Order)
Smithy Lane	L13	2 (which revokes revision Sheet 1 from the 2021 Order)
Padeswood Road	K10	2 (which revokes revision Sheet 1 from the 2021 Order)
South	K11	2 (which revokes revision Sheet 1 from the 2021 Order)

SCHEDULE 2 20 MPH DRURY

Road Name	Map Schedule	Sheet Revision
Drury Lane	L12 M12	2 (which revokes revision Sheet 1 from the 2021 Order) 2 (which revokes revision Sheet 1 from the 2021 Order)

SCHEDULE 3 20 MPH ALLTAMI

Road Name	Мар	Sheet Revision		
april 10 to	Schedule			
White Farm Road	K13	2 (which revokes revision Sheet 1 from the 2021 Order)		
Alltami Road	K12	2 (which revokes revision Sheet 1 from the 2021 Order)		
	K13	2 (which revokes revision Sheet 1 from the 2021 Order)		

SCHEDULE 4 20 MPH MYNYDD ISA

Road Name	Мар	Sheet Revision	
	Schedule		
Chambers Lane	J11	2 (which revokes revision Sheet 1 from the 2021 Order)	
	J12	2 (which revokes revision Sheet 1 from the 2021 Order)	
Bryn Road	K12	2 (which revokes revision Sheet 1 from the 2021 Order)	

SCHEDULE 5 20 MPH NEW BRIGHTON

Road Name	Map Schedule	Sheet Revision
Bryn Lane	J13	2 (which revokes revision Sheet 1 from the 2021 Order)
New Brighton Road	J13	2 (which revokes revision Sheet 1 from the 2021 Order)
Cae Isa	J13	2 (which revokes revision Sheet 1 from the 2021 Order)

SCHEDULE 6 20 MPH BRYN Y BAAL

Road Name	Map Schedule	Sheet Revision
Bryn Y Baal Road	J12	2 (which revokes revision Sheet 1 from the 2021 Order)
	J13	2 (which revokes revision Sheet 1 from the 2021 Order)

SCHEDULE 7 20 MPH BURNTWOOD

Road Name	Map Schedule	Sheet Revision
Burtnwood Road	L12	2 (which revokes revision Sheet 1 from the 2021 Order)
	L13	2 (which revokes revision Sheet 1 from the 2021 Order)

THE COMMON SEAL of

FLINTSHIRE COUNTY COUNCIL
)
was hereunto affixed
)
this 19^h day of January 2022
)
in the presence of:
CHAIRMAN

LEGAL SERVICES MANAGER

LEGAL SERVICES MANAGER
CHIEF OFFICER GOVERNANCE



The County Council of Flintshire (Chester Close, Caernaryon Close and Various Roads Shotton) (20 mph Speed Restriction) Order 2002

The County Council of Flintshire (hereinafter referred to as "the Council") in exercise of its powers under Section 84(1)(a) and (2) of the Road Traffic Regulation Act 1984 (which said Act of 1984 is hereinafter referred to as "the Act of 1984") and of all other enabling powers and after consultation with the Chief Officer of the Police in accordance with Part III of Schedule 9 to the Act of 1984 hereby makes the following Order:-

- 1. In this Order except where otherwise stated any reference in this Order to a numbered Article or Schedule is a reference to the Article or Schedule bearing that number in this Order.
- No person shall except upon the direction or with the permission of a police constable in uniform or of a traffic warden cause any motor vehicle to be driven at a speed exceeding 20 miles per hour on the roads specified in the Schedule to this Order.
- 3. The Order shall come into operation on 11th March 2002 and may be cited as the County Council of Flintshire (Chester Close, Caernarvon Close and Various Roads) (20 mph Speed Restriction) Order 2002

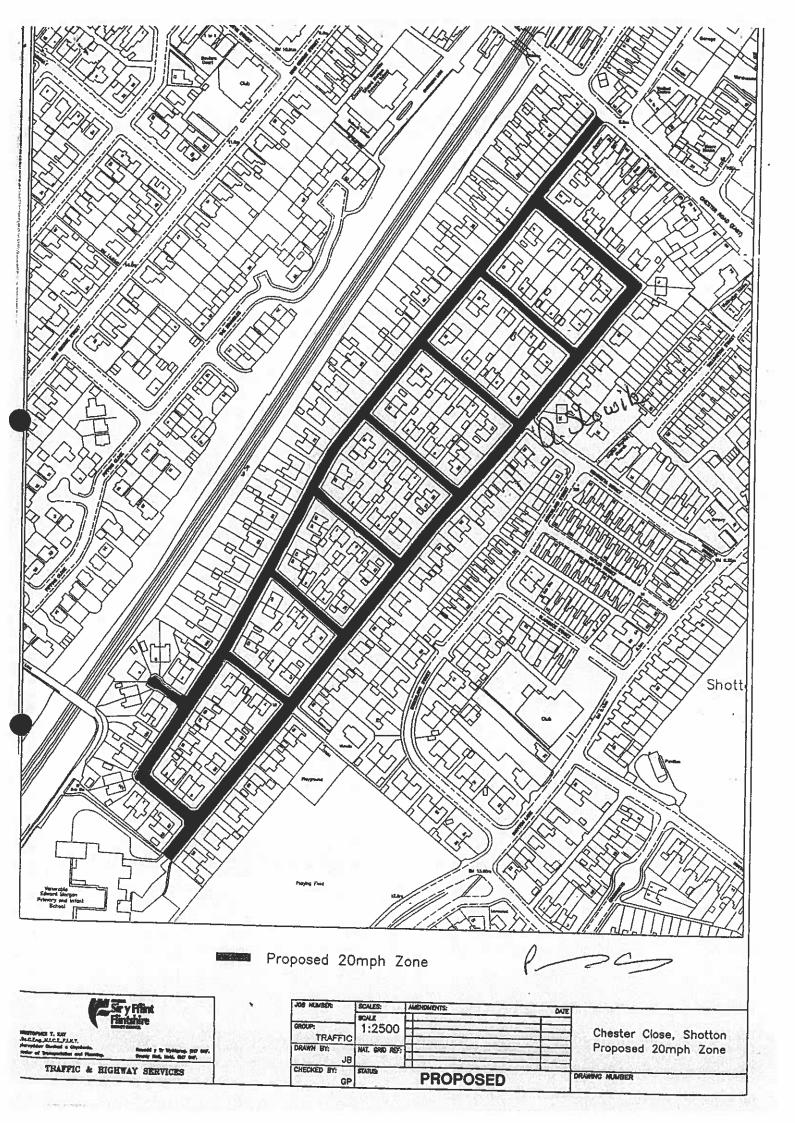
SCHEDULE

The whole length of Chester Close, Caemarvon Close, St.Davids Drive, Marina Drive, Gloucester Avenue, Connaught Avenue, Windsor Avenue, Kent Avenue, York Avenue, Kensington Avenue and Stanley Place, Shotton.

THE COMMON SEAL of THE COUNTY)
COUNCIL OF FLINTSHIRE)
was hereunto affixed the 26th day of)
February 2002 in the presence of:-)

CHAIRMAN a. Slowik

ASSISTANT COUNTY SECRETARY



THE FLINTSHIRE COUNTY COUNCIL (KNOWLE LANE AND MOUNTAIN CLOSE BUCKLEY) (20 mph Speed Limit Zone) Order 2019

ORDER

as within

Stephen O Jones
Chief Officer (Streetscene & Transportation)
Flintshire County Council
County Hall
Mold
Flintshire
CH7 6NF

THE FLINTSHIRE COUNTY COUNCIL (KNOWLE LANE AND MOUNTAIN CLOSE BUCKLEY) (20 mph Speed Limit Zone) Order 2019

The Flintshire County Council (hereinafter referred to as "the Council") in exercise of its powers under Section 84 of the Road Traffic Regulation Act 1984 (hereinafter referred to as the "Act of 1984") and all other enabling powers and after consultation with the Chief Officer of Police in accordance with Part III of Schedule 9 to the Act of 1984, hereby makes the following Order:

- 1. In this Order except where otherwise stated any reference in this Order to a numbered Article or Schedule is a reference to the Article or Schedule bearing that number in this Order
- No person shall drive any motor vehicle at a speed exceeding 20 miles per hour on the length of roads specified in the Schedule to this Order.
- 3. The Interpretation Act 1978 shall apply for the interpretation of this Order as it applies for the interpretation of an Act of Parliament.
- This Order shall come into operation on the 18th January 2019 and may be cited as The Flintshire County Council (Knowle Lane and Mountain Close, Buckley) (20 mph Speed Limit Zone) Order 2019

SCHEDULE 20MPH Speed Limit Zone

Knowle Lane: from a point 12 metres South West of the junction with Oak Tree Close, for a distance of 172 metres in a South West direction.

Mountain Close: from its junction with Knowle Lane for its entire length.

THE COMMON SEAL of FLINTSHIRE COUNTY COUNCIL was hereunto affixed this 8th day of January 2019 in the presence of :-

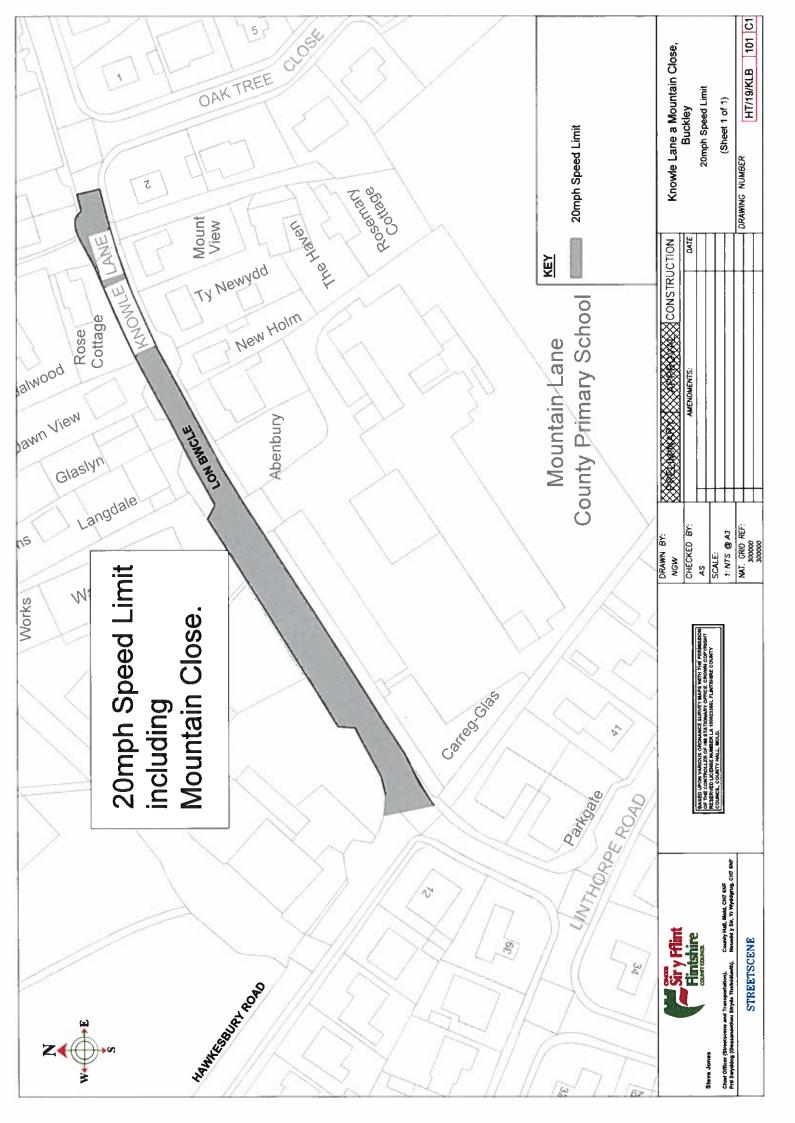
CHAIR

LEGAL SERVICES MANAGER

57800

CHIEF OFFICER (GOVERNANCE)





THE FLINTSHIRE COUNTY COUNCIL CROSS STREET, WELL STREET, PANTON PLACE AND HIGH STREET, HOLYWELL (20MPH SPEED LIMIT ZONE) ORDER 2019

ORDER

as within



Stephen O Jones
Chief Officer (Streetscene and Transportation)
Flintshire County Council
County Hall
Mold
Flintshire
CH7 6NF

THE FLINTSHIRE COUNTY COUNCIL CROSS STREET, WELL STREET, PANTON PLACE AND HIGH STREET, HOLYWELL (20MPH SPEED LIMIT ZONE) ORDER 2019

The Flintshire County Council (hereinafter referred to as "the Council") in exercise of its powers under Section 84 of the Road Traffic Regulation Act 1984 (hereinafter referred to as the "Act of 1984") and all other enabling powers and after consultation with the Chief Officer of Police in accordance with Part III of Schedule 9 to the Act of 1984, hereby makes the following Order:

- 1. In this Order except where otherwise stated any reference in this Order to a numbered Article or Schedule is a reference to the Article or Schedule bearing that number in this Order
- 2. No person shall drive any motor vehicle at a speed exceeding 20 miles per hour on the lengths of road specified in the Schedule to this Order.
- 3. The Interpretation Act 1978 shall apply for the interpretation of this Order as it applies for the interpretation of an Act of Parliament.
- 4. This Order shall come into operation on the 15th November 2019 and may be cited as The Flintshire County Council (Cross Street, Well Street, Panton Place and High Street, Holywell) (20 mph Speed Limit Zone) Order 2019.

SCHEDULE

20MPH Speed Limit Zone

Cross Street, Holywell: The entire length

High Street, Holywell: The entire length

Panton Place: From its junction with High Street, for a distance of 31 metres in a

South Westerly direction.

Well Street: From its junction with High Street to the A5026, a distance of 31

metres, in a Northerly direction.

THE COMMON SEAL of FLINTSHIRE
COUNTY COUNCIL was hereunto affixed this
day of 12th day of November 2019 in the presence of :-

CHAIR Marion Bateman.

LEGAL SERVICES MANAGER

THE FLINTSHIRE COUNTY COUNCIL (Ffordd Pennant and Service Road, Maes Pennant, Mostyn) (20 mph Speed Limit Zone) Order 2018

ORDER

as within



Steve Jones
Chief Officer (Streetscene & Transportation)
Flintshire County Council
County Hall
Mold
Flintshire
CH7 6NF

THE FLINTSHIRE COUNTY COUNCIL (Ffordd Pennant and Service Road, Maes Pennant, Mostyn) (20 mph Speed Limit Zone) Order 2018

The Flintshire County Council (hereinafter referred to as "the Council") in exercise of its powers under Section 84 of the Road Traffic Regulation Act 1984 (hereinafter referred to as the "Act of 1984") and all other enabling powers and after consultation with the Chief Officer of Police in accordance with Part III of Schedule 9 to the Act of 1984, hereby makes the following Order:

- 1. In this Order except where otherwise stated any reference in this Order to a numbered Article or Schedule is a reference to the Article or Schedule bearing that number in this Order
- 2. No person shall drive any motor vehicle at a speed exceeding 20 miles per hour on the length of roads specified in the Schedule to this Order.
- 3. The Interpretation Act 1978 shall apply for the interpretation of this Order as it applies for the interpretation of an Act of Parliament.
- 4. This Order shall come into operation on the 27th April 2018 and may be cited as The Flintshire County Council (Ffordd Pennant and Service Road, Maes Pennant, Mostyn) (20 mph Speed Limit Zone) Order 2018

SCHEDULE 20MPH Speed Limit Zone

Ffordd Pennant: from a point 20 metres North West of its junction with Ygerddi. for a distance of 422 metres in a North Westerly direction.

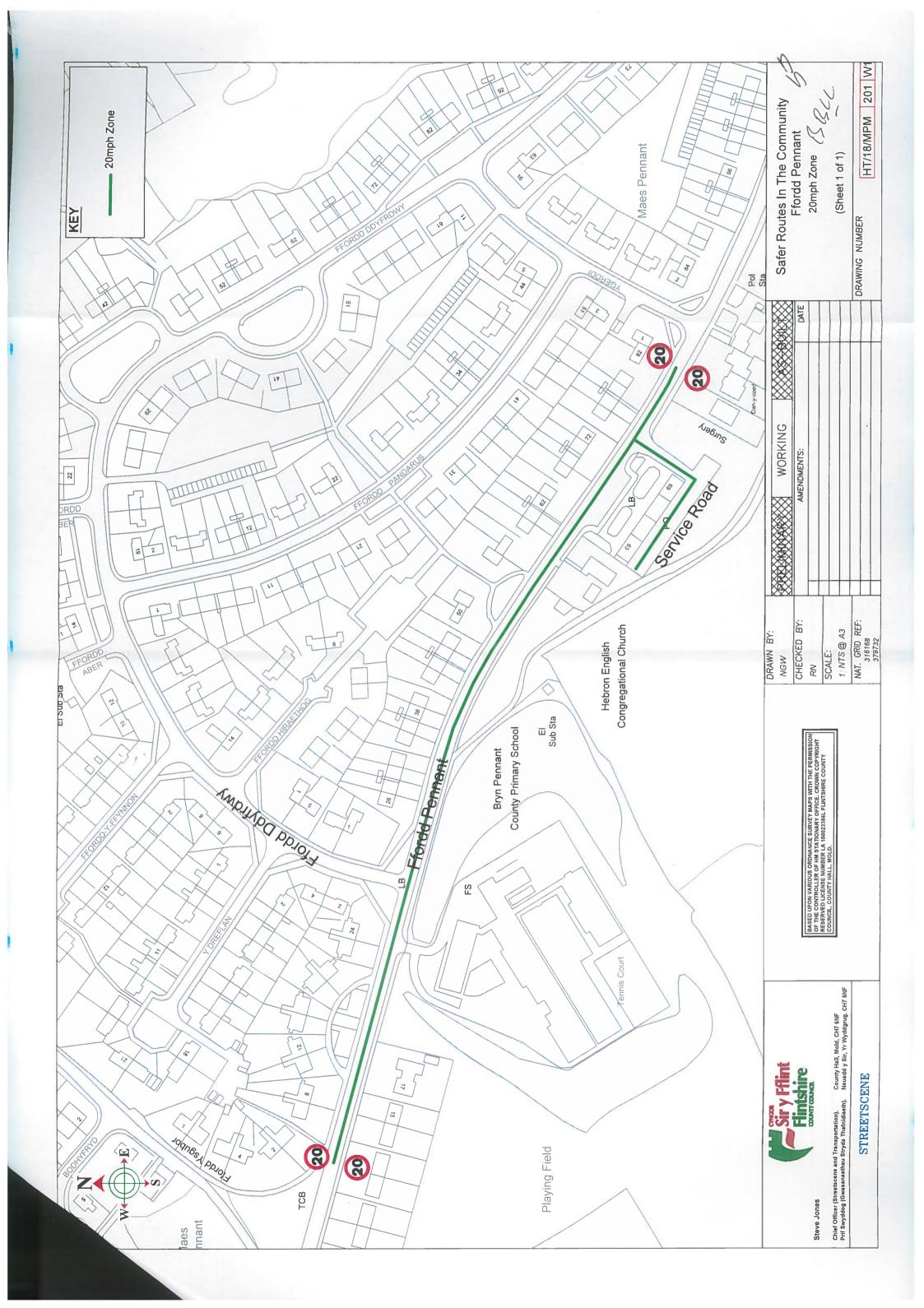
Service Road adjacent to property numbers 63 – 69 Ffordd Pennant: from its junction with Ffordd Pennant for its entire length.

THE COMMON SEAL of FLINTSHIRE COUNTY COUNCIL was hereunto affixed this 10th day of April 2018 in the presence of :-

Us Ann

CHAIR

SENIOR SOLICITOR/CHIEF OFFICER (GOVERNANCE)



The Flintshire County Council (B5101 Ffynnon Farm (Unclassified Road) Llanfynydd) (20mph Speed Limit) Order 2016

ORDER

as within

Steve Jones
Chief Officer (Streetscene and Transportation)
Flintshire County Council
County Hall
Mold
Flintshire
CH7 6NF
T470312A

The Flintshire County Council (B5101 Ffynnon Farm (Unclassified Road), Llanfynydd) (20mph Speed Limit) Order 2016

The Flintshire County Council (hereinafter referred to as "the Council") in exercise of its powers under Section 84 of the Road Traffic Regulation Act 1984 (hereinafter referred to as the "Act of 1984") and all other enabling powers and after consultation with the Chief Officer of Police in accordance with Part III of Schedule 9 to the Act of 1984, hereby makes the following Orders:

- In this Order except where otherwise stated any reference in this Order to a numbered Article or Schedule is a reference to the Article or Schedule bearing that number in this Order
- No person shall drive any motor vehicle at a speed exceeding 20 miles per hour on the length of road specified in the Schedule to this Order.
- 3. The Interpretation Act 1978 shall apply for the interpretation of this Order as it applies for the interpretation of an Act of Parliament.
- This Order shall come into operation on the 12th August 2016 and may be cited as The Flintshire County Council (B5101 Ffynnon Farm (Unclassified Road), Llanfynydd) (20 mph Speed Limit) Order 2016.

SCHEDULE 20MPH Speed Limit

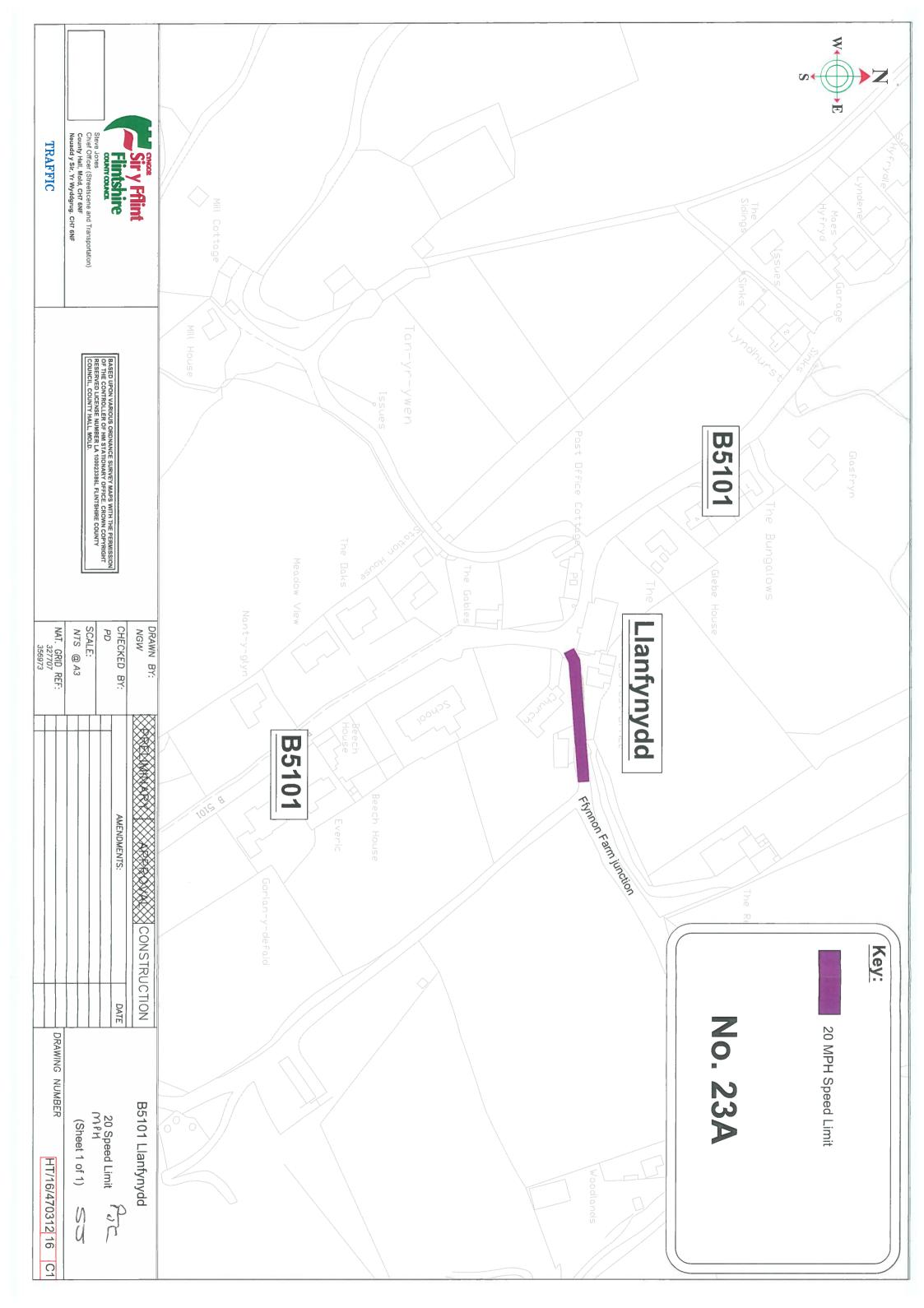
Ffynnon Farm (Unclassified Road): From its junction with B5101 Llanfynydd for a distance of 56 metres in a north-easterly direction.

THE COMMON SEAL of FLINTSHIRE COUNTY COUNCIL was hereunto affixed this 9th day of August 2016 in the presence of :-

CHAIR 95 Center

SENIOR SOLICITOR/CHIEF OFFICER (GOVERNANCE)





THE FLINTSHIRE COUNTY COUNCIL
(VARIOUS ROADS WITHIN BUCKLEY, MYNYDD ISA, DRURY, NEW BRIGHTON,
BURNTWOOD, BRYN Y BAAL AND ALLTAMI, FLINTSHIRE)
(20 mph Speed Limit) Order 2022

ORDER

as within

Katie Wilby
Chief Officer (Streetscene & Transportation)
Flintshire County Council
County Hall
Mold
Flintshire
CH7 6NF

THE FLINTSHIRE COUNTY COUNCIL (VARIOUS ROADS WITHIN BUCKLEY, MYNYDD ISA, DRURY, NEW BRIGHTON, BURNTWOOD, BRYN Y BAAL AND ALLTAMI) (20 mph Speed Limit) Order 2022

The Flintshire County Council (hereinafter referred to as "the Council") in exercise of its powers under Section 84 of the Road Traffic Regulation Act 1984 (hereinafter referred to as the "Act of 1984") and all other enabling powers and after consultation with the Chief Officer of Police in accordance with Part III of Schedule 9 to the Act of 1984, hereby makes the following Order:

- 1. In this Order except where otherwise stated any reference in this Order to a numbered Article or Schedule is a reference to the Article or Schedule bearing that number in this Order
- 2. No person shall drive any motor vehicle at a speed exceeding 20 miles per hour on the length of roads specified in the Schedules to this Order and on Map Schedules J11, J12, J13, K11, K12, K13, L11, L12 and L13.
- 3. The Interpretation Act 1978 shall apply for the interpretation of this Order as it applies for the interpretation of an Act of Parliament.
- 4. This Order shall come into operation on the 28th February 2022 and may be cited as The Flintshire County Council (VARIOUS ROADS WITHIN BUCKLEY, MYNYDD ISA, DRURY, NEW BRIGHTON, BURNTWOOD, BRYN Y BAAL AND ALLTAMI) (20 mph Speed Limit) Order 2022.

SCHEDULE 1 20MPH Speed Limit Buckley

ABERLLANERCH DRIVE:-	For its entire length
ACCESS ROAD OFF PADESWOOD ROAD NORTH:-	For its entire length
ACCESS ROAD TO BUCKLEY MEDICAL CENTRE:-	For its entire length
ACCESS ROAD TO ELFED HIGH SCHOOL:-	For its entire length
ACORN CLOSE:-	For its entire length
AINSDALE CLOSE:-	For its entire length
ALEXANDRA COURT:-	For its entire length
ALYN ROAD:-	For its entire length
ARGOED ROAD:-	For its entire length
ASH DRIVE:-	For its entire length
AVONDALE ROAD:-	For its entire length
B5127 LIVERPOOL ROAD: From its junction with the A549, to a p	oint 42 metres south
west of its junction with Alltami road	
B5127 MILL LANE:-	For its entire length
BANK ROW:-	For its entire length
BEAUMARIS CLOSE:-	For its entire length
BECKETTS LANE:-	For its entire length
BEECHTREE ROAD:-	For its entire length

BELMONT CRESCENT:-For its entire length **BELMONT WAY:-**For its entire length **BELMONT ROAD:-**For its entire length **BENTLEY AVENUE:-**For its entire length **BERWYN CLOSE:-**For its entire length **BILBERRY GROVE:-**For its entire length **BIRCH CLOSE:-**For its entire length **BIRKDALE AVENUE:-**For its entire length **BISTRE AVENUE:-**For its entire length **BISTRE CLOSE:-**For its entire length **BOD OFFA DRIVE:-**For its entire length **BOUNDARY ROW:-**For its entire length **BRAMBLE CLOSE:-**For its entire length **BRIAR DRIVE:-**For its entire length **BRICKBARN CLOSE:-**For its entire length **BRICKFIELDS:-**For its entire length **BRINDLE CLOSE:-**For its entire length **BROOKHILL CLOSE:-**For its entire length **BROOKHILL WAY:-**For its entire length **BRYN AWELON:-**For its entire length **BRYN MAWR:** For its entire length **BRYNWOOD DRIVE:-**For its entire length **BUTTERLEY DRIVE:-**For its entire length C105:-For its entire length C110:-For its entire length C195:-For its entire length **CAERPHILLY ROAD:-**For its entire length **CATHERALL AVENUE:-**For its entire length **CEDAR CLOSE:-**For its entire length CHESHIRE LANE:-For its entire length CHURCH CLOSE:-For its entire length CHURCH ROAD SERVICE ROAD FROM PROPERTIES 15 TO 45:-For its entire length CHURCH ROAD SERVICE ROAD FROM PROPERTIES 92 TO 110:-For its entire length **CHURCH VIEW:-**For its entire length **CLAYTON ROAD:-**For its entire length **CLOS Y CAPEL:-**For its entire length **CLWYD GROVE:-**For its entire length **COLLIERS WAY:-**For its entire length **CONNISTON DRIVE:-**For its entire length **CONWAY AVENUE:-**For its entire length **COPPAFIELD CLOSE:-**For its entire length **COTTAGE GARDENS:-**For its entire length **CRICCIETH CLOSE:-**For its entire length **CROMWELL AVENUE:-**For its entire length **CWRT BRENIG:-**For its entire length DAISY HILL ROAD:-For its entire length DALESIDE:-For its entire length **DAWN CLOSE:-**For its entire length

DEGANWY CLOSE:-For its entire length **DELAMERE AVENUE:-**For its entire length **DENBIGH CLOSE:-**For its entire length **DERW NEWYDD:-**For its entire length **DUFFRYN CLOSE:-**For its entire length **DUKES FIELD DRIVE:-**For its entire length **DUKESFIELD CLOSE:-**For its entire length **EGLWYS CLOSE:-**For its entire length **ELFED DRIVE:-**For its entire length **ELM GROVE:-**For its entire length **ETNA COURT:-**For its entire length **ETNA ROAD:-**For its entire length **EWLOE HEATH:-**For its entire length

From its junction with Liverpool Road, to a point 19 metres **EWLOE PLACE:-**

For its entire length

For its entire length

north west of Ewloe Heath

FARM CLOSE:-For its entire length **FARM ROAD:-**For its entire length FFORDD DOL GWYN:-For its entire length FFORDD Y BRENIN:-For its entire length FIELD FARM LANE:-For its entire length FIELD FARM ROAD:-For its entire length **FOREST WALK:-**For its entire length FOREST CLOSE:-For its entire length FRASER DRIVE:-For its entire length **GRANGE MOUNT COURT:-**For its entire length **GRASMERE CRESCENT:-**For its entire length **GROSVENOR DRIVE:-**For its entire length **GWEL Y MYNYDD:-**For its entire length HANCOCKS LANE:-For its entire length HANMER CLOSE:-For its entire length HANSON DRIVE:-For its entire length HARLECH CLOSE:-For its entire length HAWKESBURY ROAD:-For its entire length **HAWTHORNE AVENUE:-**For its entire length **HEATHLAND CLOSE:-**For its entire length HERITAGE DRIVE:-For its entire length **HEWITTS LANE:-**For its entire length HIBBERTS COURTYARD:-For its entire length **HIGHER COMMON CLOSE:-**For its entire length **HIGHER COMMON ROAD:-**For its entire length HIGHER COMMON WAY:-For its entire length **HIGHFIELD DRIVE:-**For its entire length HILLARY GROVE:-For its entire length HILLSIDE CRESCENT:-For its entire length **HILLSVIEW ROAD:-**For its entire length **HOLLY CLOSE:-**For its entire length

HOLMLEIGH CLOSE:-

HOPE VIEW COURT:-

HORNBEAM AVENUE:-For its entire length JACOBEAN WAY:-For its entire length JUBILEE COURT:-For its entire length KILN CLOSE:-For its entire length **KNOWLE HILL CLOSE:-**For its entire length **KNOWLE LANE:-**For its entire length LAKESIDE CLOSE:-For its entire length **LAMBS LANE:-**For its entire length LAMBS POTTERY COURT:-For its entire length LANGDALE AVENUE:-For its entire length LANGFORD CRESCENT:-For its entire length For its entire length LAUREL DRIVE:-**LEA DRIVE:-**For its entire length LEESWOOD ROAD:-For its entire length **LEXHAM GREEN CLOSE:-**For its entire length LINDERICK AVENUE:-For its entire length LINK ROAD BETWEEN 143 AND 145 BRYN AWELON:-For its entire length LINK ROAD FROM BRYN AWELON TO PEN Y MAES:-For its entire length LINTHORPE CLOSE:-For its entire length LINTHORPE GARDENS:-For its entire length LINTHORPE ROAD:-For its entire length **LLWYN LLUS:-**For its entire length LLYS BERLLAN:-For its entire length LLYS HAMPSON:-For its entire length LLYS MAI:-For its entire length For its entire length LLYS TY COED:-LYME GROVE:-For its entire length **MAELOR CLOSE:-**For its entire length MANOR DRIVE:-For its entire length MAPLE GROVE:-For its entire length MARBURY AVENUE:-For its entire length **MAXWELL CLOSE:-**For its entire length **MAYFIELD DRIVE:-**For its entire length **MEGS LANE:-**For its entire length MELBOURNE ROAD:-For its entire length MIDDLE COMMON LANE:-For its entire length **MILLSTONE COURT:-**For its entire length MINERS WAY:-For its entire length **MOEL VIEW ROAD:-**For its entire length **MOLD ROAD:-**For its entire length MOLD ROAD SERVICE ROAD OFF BOD OFFA DRIVE:-For its entire length **MONZA CLOSE:-**For its entire length **MOOREFIELDS:-**For its entire length **MOUNTAIN CLOSE:-**For its entire length MUIRFIELD ROAD:-For its entire length **MYRTLE ROAD:-**For its entire length NANT GLYN:-For its entire length NANT MAWR COURT:-For its entire length

NANT MAWR CRESCENT:-For its entire length NANT MAWR ROAD:-For its entire length **NANT VIEW COURT:-**For its entire length **NEW MOUNT:-**For its entire length **NEWTHORN PLACE:-**For its entire length OAK DRIVE:-For its entire length OAK TREE CLOSE:-For its entire length OAKFIELD ROAD:-For its entire length **OCHRY WAEN:-**For its entire length OLD BANK LANE:-For its entire length **OLD BRUNSWICK:-**For its entire length ORCHARD CLOSE:-For its entire length OVERLEIGH DRIVE:-For its entire length **OVERTON CLOSE:-**For its entire length PADESWOOD COURT:-For its entire length PADESWOOD ROAD NORTH:- For its entire length

PADESWOOD ROAD SOUTH: From its junction with Precinct Way, to a point 87 metres

For its entire length

south of its junction with Megs Lane.

PANT Y FOWNOG DRIVE: For its entire length PARK ROAD:-For its entire length PARK WALK:-For its entire length PARKSIDE:-For its entire length PEMBA DRIVE:-For its entire length **PEN Y MAES:-**For its entire length **PENLEY ROAD:-**For its entire length PENTRE LANE:-For its entire length **POTTERS WAY:-**For its entire length POTTERSWHEEL CLOSE:-For its entire length POWELL ROAD:-For its entire length POWYS CLOSE:-For its entire length PREN HILL:-For its entire length PRINCE OF WALES COURT:-For its entire length PRINCESS AVENUE:-For its entire length PRINCESS COURT:-For its entire length QUARRY BANK:-For its entire length QUEENS DRIVE:-For its entire length **RED ROAD:-**For its entire length RHODFA PALIN:-For its entire length RHUDDLAN ROAD:-For its entire length **ROMAN WAY:-**For its entire length **ROWAN CLOSE:-**For its entire length **RUSTIC CLOSE:-**For its entire length **RUTHIN CLOSE:-**For its entire length RYDAL DRIVE:-For its entire length SELSDON CLOSE:-For its entire length SILVERSTONE DRIVE:-For its entire length SOUTH FIELDS CLOSE:-For its entire length **SOUTH VIEW:-**

SOUTHSIDE:-**SPON GREEN:-**SPRINGFIELD DRIVE:-ST ANDREWS DRIVE:-ST DAVIDS CLOSE:-ST JOHNS CLOSE:-ST MELLORS ROAD:-STANLEY ESTATE:-STANLEY ROAD:-**SUNNINGDALE:-SWAIN AVENUE:-TABERNACLE STREET:-**TAN Y BRYN:-**TERRACOTTA WAY:-TERRIG CRESCENT:-**THE BRACKENS:-THE HOLLIES:-THE OLD HALL:-THE PRECINCT WAY:-THE SIDINGS:-**TILERS CLOSE:-**TRAM LANE:-TRAM ROAD:-TRYFAN COURT:-**ULLSWATER ROAD:-UNADOPTED ACCESS OFF KNOWLE LANE: UNADOPTED ACCESS TO ROSE MOUNT:-UNADOPTED ACCESS TO SOMMERFIELD:-VICTORIA AVENUE:-VICTORIA COURT:-VICTORIA ROAD:-WATTS COURT:-WELL STREET:-WENTWORTH CLOSE:-WEST COURT:-WEST VIEW:-**WESTBOURNE CRESCENT:-**WESTBROOK DRIVE:-WESTBURY DRIVE:-**WHEATLEY COURT:-**WILKINSON COURT:-**WILLOW CLOSE:-WILLOW GROVE:-

WINDMILL CLOSE:

WINDMILL ROAD:

For its entire length For its entire length

SCHEDULE 2 20MPH Speed Limit Mynydd Isa

ASH GROVE: - For its entire length For its entire length

ACCESS TO INFANTS SCHOOL OFF

BEECH GROVE: - For its entire length BRON YR EGLWYS: - For its entire length BRYAN GROVE: - For its entire length BRYN CLWYD: - For its entire length BRYN DERWEN: - For its entire length BRYN OFFA: - For its entire length

BRYN Y BAAL ROAD:- From Chambers Lane, to a point 53 metres from its

junction with Yr Ydlan in a North Westerly direction.

BOD OFFA LANE:
C114:
CARTON ROAD:
For its entire length

For its entire length

CHAMBERS LANE:- From a point 39 metres South of Mercia

drive to Bryn-y-Baal Road

CLWYD AVENUE: COLLIERS LANE: CRUD Y GWYNT: CWM CLOSE: EAST CLOSE: ELLESMERE ROAD: For its entire length
For its entire length
For its entire length
For its entire length

ELLESMERE ROAD: - For its entire length
ELM WALK: - For its entire length
ENGLEFIELD CRESCENT: - For its entire length

ERW FACH: -For its entire length **ERW GOED: -**For its entire length FFORDD BRIGOG:-For its entire length FFORDD FER:-For its entire length FFORDD OFFA: -For its entire length **GARDD EIRLYS: -**For its entire length **GRAYS ROAD:-**For its entire length **HIGHFIELD AVENUE:-**For its entire length LLWYN DERW: -For its entire length

LLYS ARGOED: -For its entire length LLYS DEDWYDD: -For its entire length LLYS FAMMAU: -For its entire length LLYS WYLFA: -For its entire length **MERCIA DRIVE: -**For its entire length MOEL GANOL: -For its entire length **MOEL GRON: -**For its entire length **MOEL VIEW ROAD: -**For its entire length

MOLD ROAD SERVICE ROAD OFF

WYLFA AVENUE: - For its entire length

MOLD ROAD SERVICE ROAD OFF ALYNDALE AVENUE: For its entire length MOLD ROAD SERVICE ROAD OFF MERCIA DRIVE: -For its entire length MOLD ROAD SERVICE ROAD OFF PARK AVENUE: -For its entire length **MOUNT CLOSE: -**For its entire length **MOUNTAIN VIEW AVENUE: -**For its entire length OVERDALE AVENUE: -For its entire length PEN Y LON: -For its entire length PEN Y MAES: -For its entire length PINE GROVE: -For its entire length **PREN AVENUE: -**For its entire length **ROSE LANE: -**For its entire length THE CEDARS: -For its entire length TIR WAT: -For its entire length TREM AFON: -For its entire length **UWCH Y NANT:-**For its entire length **VALE DRIVE:-**For its entire length **WATS DYKE AVENUE: -**For its entire length **WEST VIEW DRIVE: -**For its entire length **WYLFA AVENUE: -**For its entire length

SCHEDULE 3 20MPH Speed Limit New Brighton

ARGOED VIEW: -For its entire length For its entire length **ARGOED AVENUE: -CLWYD CRESCENT: -**For its entire length **EAST VIEW: -**For its entire length **GOSMORE ROAD: -**For its entire length **HAZEL GROVE: -**For its entire length LINDUM CLOSE: -For its entire length **MOEL FAMMAU ROAD: -**For its entire length **MOOR CROFT: -**For its entire length OAKFIELDS: -For its entire length

SCHEDULE 4 20MPH Speed Limit Alltami

FFORDD BRANNAN: FFORDD ROWLANDS: CWRT RIGBY: CWRT NUTTALL: -

For its entire length For its entire length For its entire length For its entire length LON PRITCHARD:
DAVIESS COTTAGES UNADOPTED ACCESS:
BRYN ROAD:
For its entire length

SCHEDULE 5 20MPH Speed Limit Burntwood

DINGHOUSE PRIVATE ROAD:
DINGHOUSE WOOD:
DAULWYN ROAD:
PEN Y COED ROAD:
WOODCROFT:
C136:
WOODSIDE CLOSE:
For its entire length

SCHEDULE 6 20MPH Speed Limit Drury

For its entire length

ACCESS ROAD TO PROPERTIES 112 TO For its entire length 126 DRURY LANE: -**BANK LANE: -**For its entire length **BEECH ROAD: -**For its entire length **BURNTWOOD COURT: -**For its entire length **BUNGALOW ACCESS ROAD OFF** CLYDESDALE ROAD: -For its entire length FAIRFIELD ROAD: -For its entire length **GLYNNE ARMS CLOSE: -**For its entire length HAWARDEN DRIVE: -For its entire length LAKE COURT: -For its entire length **MORNINGTON CRESCENT: -**For its entire length **MEADOW AVENUE: -**For its entire length **MOUNT PLEASANT ROAD: -**For its entire length **NEWTON DRIVE: -**For its entire length OAKWOOD GROVE: -For its entire length PINEWOOD ROAD: -For its entire length PARK VIEW: -For its entire length ROSEWOOD GROVE: -For its entire length SILVERDALE AVENUE: -For its entire length THE BRAMBLES: -For its entire length

WAVERLEY DRIVE: -

SCHEDULE 7 20MPH Speed Limit Bryn Y Baal

ACCESS TO ARGOED HIGH SCHOOL OFF

SNOWDEN AVENUE: -

ALWEN AVENUE: -)

ARAN CLOSE: -

BERWYN CLOSE: -

BRYN ROAD SERVICE ROAD OFF LLEWELYN DRIVE: -

BRYN ROAD: -

BRYN Y BAAL ROAD: -

BRYN DERW FARM ACCESS LOOP: -

C114: -

CANOL Y BRYN: -

CHERRY DRIVE: -

CLEDWEN DRIVE: -

CLOS BRYN LLYN: -

CWRT LON FAMAU: -

DAFYDD CLOSE: -

DWYFOR AVENUE: -

ELWY CLOSE: -

FFORDD BRENIG: -

FFORDD BRYN GWYNANT: -

FFORDD OGWEN: -

HEOL FAMMAU: -

HILL VIEW: -

ISSA FARM COURTYARD:-

LLEWELYN DRIVE: -

LLWYNON CLOSE: -

LLYS Y GRAIG: -

LLYS GWYNANT: -

LLYS PENGARTH: -

MOELWYN CLOSE: -

PARC ISSA: -

PARK AVENUE: -

PEN Y GARREG CLOSE: -

ROCKCLIFFE: -

SNOWDON AVENUE: -

YR YDLAN: -

For its entire length

For its entire length For its entire length

For its entire length

For its entire length

For its entire length

For its entire length

For its entire length

For its entire length

For its entire length

For its entire length

THE COMMON SEAL of FLINTSHIRE

COUNTY COUNCIL was hereunto affixed this 19th

day of January 2022 in the presence of :-

CHAIR

LEGAL SERVICES MANAGER

CHIEF OFFICER (GOVERNANCE)



The Flintshire County Council (Strand Walk, Strand Park and Adjacent Roads, Holywell) (20 mph Zone) Order 2013

ORDER

as within

Gareth Owens
Head of Legal and
Democratic Services
Flintshire County Council
County Hall
Mold
Flintshire

DMC/T470263

The Flintshire County Council (Strand Walk, Strand Park and Adjacent Roads, Holywell) (20 mph Zone) Order 2013

Flintshire County Council in exercise of its powers under Section 84(1)(a) and (2) of the Road Traffic Regulation Act 1984 (hereinafter referred to as the "Act of 1984") and of other enabling powers and after consultation with the Chief Officer of Police in accordance with Part III of Schedule 9 to the Act of 1984, hereby orders as follows:

- 1. No person shall cause any motor vehicle to be driven at a speed exceeding 20 miles per hour on the lengths of roads specified in the Schedule to this Order.
- 2. The Interpretation Act 1978 shall apply for the interpretation of this Order as it applies for the interpretation of an Act of Parliament.
- 3. This Order shall come into operation on the 3 June 2013 and may be cited as The Flintshire County Council (Strand Walk, Strand Park and Adjacent Roads, Holywell) (20 mph Zone) Order 2013.

SCHEDULE

Entire Lengths of Roads - Holywell

	•		
Strand Walk Strand Lane Bryn Mawr Road Deva Avenue	Strand Park Strand Crescent Heol-y-Brenin Bryn-y-Coed	Maes yr Odyn Ffordd Fer Strand Close Bryn-y-Felin	Hen Fuarth Hillside Court Wat's Dyke Ave. Bro Dirion
THE COMMON SEA)	

CHAIR Caela A hour

affixed the 28 day of May 2013 in the

presence of :-

14073

