Notice of Proposal

CASTLE PARK INDUSTRIAL ESTATE, FLINT

PROPOSED PROHIBITION OF WAITING AT ANY TIME

Flintshire County Council propose to make an Order in exercise of its powers under the Road Traffic Regulation Act 1984, the Traffic Management Act 2004, Part IV of Schedule 9 and all other enabling powers, the effect of which will be to amend The Flintshire County Council (Prohibition and Restriction of Waiting and Loading and Parking Places) (Civil Enforcement and Consolidation) Order 2013, so as to introduce:-

- 1. 'No Waiting at Any Time'
- a. At the junction of Unnamed Road 1, with Castle Park Industrial Estate Service Road.
- b. On the south western side of the Castle Park Industrial Estate Service Road.
- c. At the junction of Castle Park Industrial Estate Service Road with Unnamed Road 2.

In all other respects the present provisions of the 'The Flintshire County Council (Prohibition and Restriction of Waiting and Loading and Parking Places) (Civil Enforcement and Consolidation) Order 2013' will remain in force.

A copy of the Notice, the proposed Order, plans showing the roads affected by the proposal and a statement of the Council's reasons for proposing to make the Order, may be inspected during normal opening hours at Flintshire County Council, Flint County Offices, Chapel Street, Flint, CH6 5BD. The documents will also be available to be viewed on our website at www.Flintshire.gov.uk > Resident > Roads, Streets and Travel > Traffic Regulation Orders or you can request a copy of the documents by emailing Streetscene@flintshire.gov.uk or by calling 01352701234.

Objections to the proposed Order, together with the grounds on which they are made, should be sent in writing to the undersigned by Friday 22nd March 2024 or by emailing transportstrategyconsultation@flintshire.gov.uk quoting reference SS/TRO/JB/61

Katie Wilby,

Chief Officer (Streetscene and Transportation),

County Hall,

Mold,

Flintshire.

CH7 6NR.

Friday 1st March 2024.

THE FLINTSHIRE COUNTY COUNCIL CASTLE PARK INDUSTRIAL ESTATE, FLINT (PROHIBITION AND RESTRICTION OF WAITING AND LOADING AND PARKING PLACES) (CIVIL ENFORCEMENT AND CONSOLIDATION) (AMENDMENT NO. 61) ORDER 202-

Katie Wilby,
Chief Officer (Streetscene & Transportation),
County Hall,
Mold,
Flintshire,
CH7 6NF

THE FLINTSHIRE COUNTY COUNCIL

CASTLE PARK INDUSTRIAL ESTATE, FLINT

(PROHIBITION AND RESTRICTION OF WAITING

AND LOADING AND PARKING PLACES)

(CIVIL ENFORCEMENT AND CONSOLIDATION) (AMENDMENT NO. 61) ORDER 202-

Flintshire County Council in exercise of its powers under sections 1 (1), 2 (1)(2), 4 (2)(3) and Part IV of Schedule 9 of the Road Traffic Regulation Act 1984 ("the Act of 1984") as amended, the Traffic Management Act 2004 ("the 2004 Act") and of all other enabling powers and after consultation with the Chief Officer of Police in accordance with Part III of Schedule 9 to the Act of 1984, hereby makes the following Order:-

SECTION 1 – PRELIMINARY

Citation and commencement

- 1. This Order shall come into operation on the XXth XXX 202- and may be cited as The Flintshire County Council, Castle Park Industrial Estate, Flint, (Prohibition and Restriction of Waiting and Loading and Parking Places) (Civil Enforcement and Consolidation) (Amendment No. 61) Order 202-
- With effect from the date set out in Article 1 above, Map Schedules AL57 Sheet Revision No: 2, replaces Map Schedules AL57 Sheet Revision No: 1 respectively and all other map schedules together with the before mentioned map schedules and plans referred to in the Schedules to this Order are incorporated into The Flintshire County Council (Prohibition and Restriction of Waiting and Loading and Parking Places) (Civil Enforcement and Consolidation) Order 2013.
- 3. The interpretation Act 1978 shall apply for the interpretation on this Order as it applies for the interpretation of an Act of Parliament
- 4. In this Order, except where otherwise stated, any reference to a numbered Article or Schedule is a reference to the Article or Schedule bearing that number and any reference to a plan is reference to a plan incorporated into this order.

SCHEDULE

No Waiting at Any Time

Castle Park Industrial Estate, Flint

Road Name	Map Schedule	Sheet Revision
Castle Park Industrial Estate	AL56	1
	AL57	4 (which revokes revision Sheet 1 from the 2013 Order

THE COMMON SEAL of		
FLINTSHIRE COUNTY COUNCIL		
was hereunto affixed		
this xxth day of xxxx 202-		
in the presence of:-		

CHAIRMAN

CHIEF OFFICER (GOVERNANCE)

LEGAL SERVICES MANAGER

SENIOR SOLICITOR

CASTLE PARK INDUSTRIAL ESTATE, FLINT

PROPOSED PROHIBITION OF WAITING AT ANY TIME

Statement of Reasons for Proposing to Make the Order

Flintshire County Council propose to introduce No Waiting at Any Time restrictions (double yellow line), in the roads as listed above.

The Introduction of the No Waiting at Any Time restrictions, will improve pedestrian and cyclist safety through the removal of parked vehicles at key locations, whilst reducing congestion and improving traffic flow.

In the interests of road safety, the proposals are necessary to avoid danger to people or other traffic using the road or preventing danger arising.

The proposals are detailed in the Public Notice and in the proposed Order

Katie Wilby,

Chief Officer (Streetscene and Transportation),

County Hall,

Mold,

Flintshire.

CH7 6NR.

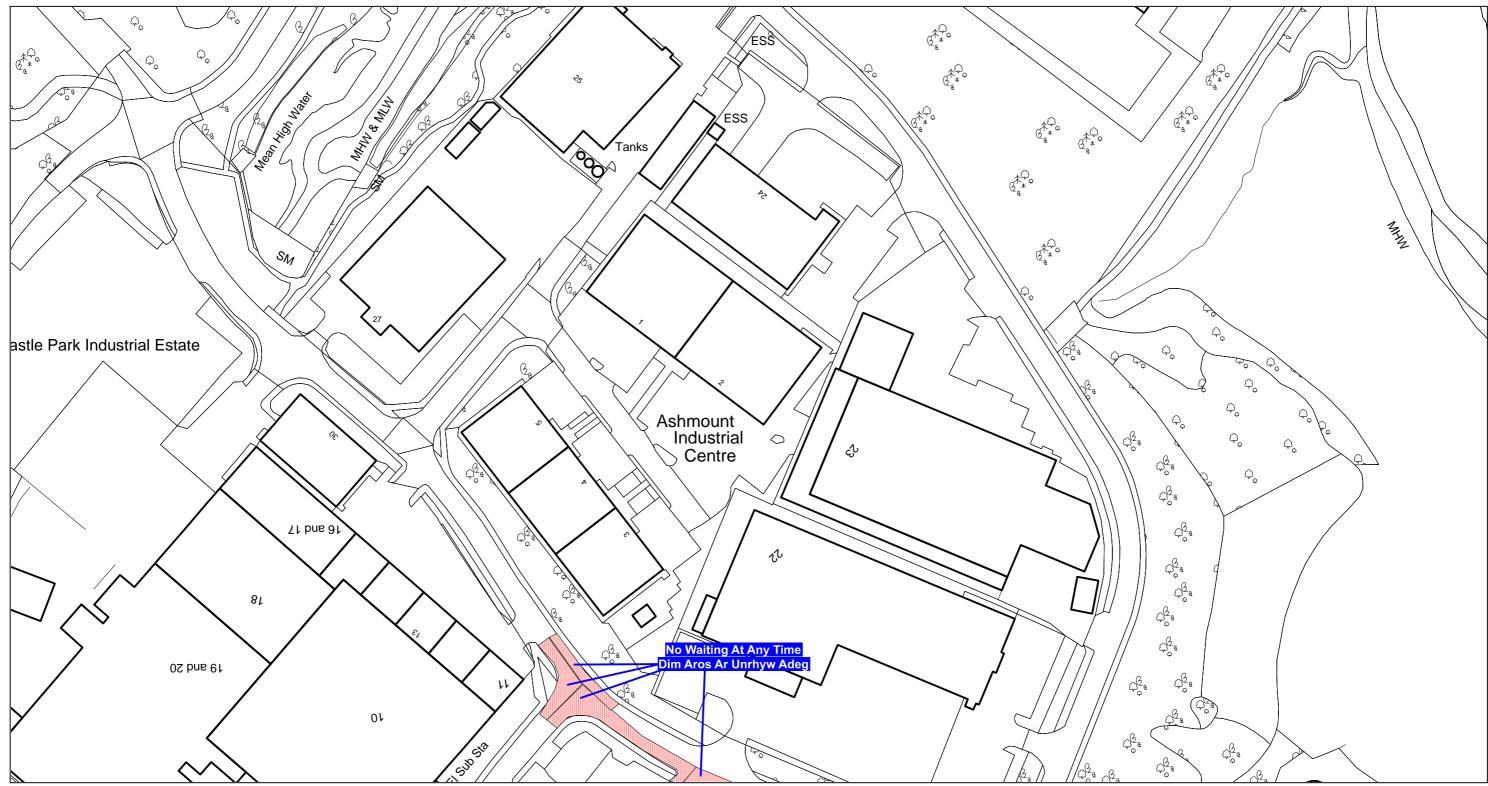
Friday 01st March 2024.

AREA CODE:AL56 COD ARDAL:AL56



Sheet Revision No: 1 Rhif Adolgiad Y Ddalen: 1

Sheet active from: xxxxxx 20xx Dalen yn weithredol o: xxxxxx 20xx



Scale: 1:1250 Graddfa: 1:1250

This map is reproduced from Ordnance Survey material with the permission of Ordnance Survey on behalf of the Controller of Her Majesty's Stationary Office ©Crown Copyright. Unauthorised reproduction infringes Crown Copyright and may lead to prosecution or civil proceedings. Licence No. 100023386

Atgynhyrchir y map hwn o ddeunydd yr Ordnance Survey gyda chaniatad yr Ordnance Survey ar ran Rheolwr Llyfrfa Ei Mawrhydi ©Hawlfraint y Goron. Mae atgynhyrchu heb ganiatad yn torri hawlfraint y Goron a gall hyn arwain at erlyniad neu achos sifil. Rhif trwydded 100023386

The Flintshire County Council (Prohibition and Restriction of Waiting and Loading and Parking Places) (Civil Enforcement and Consolidation) (Amendment 61) Order 202x

of and Consolidation) (Amendment 61) Order 202x

Cyngor Sir

Cyngor Sir

Cyngor Sir

Cyfarwyddiaeth yr Amg

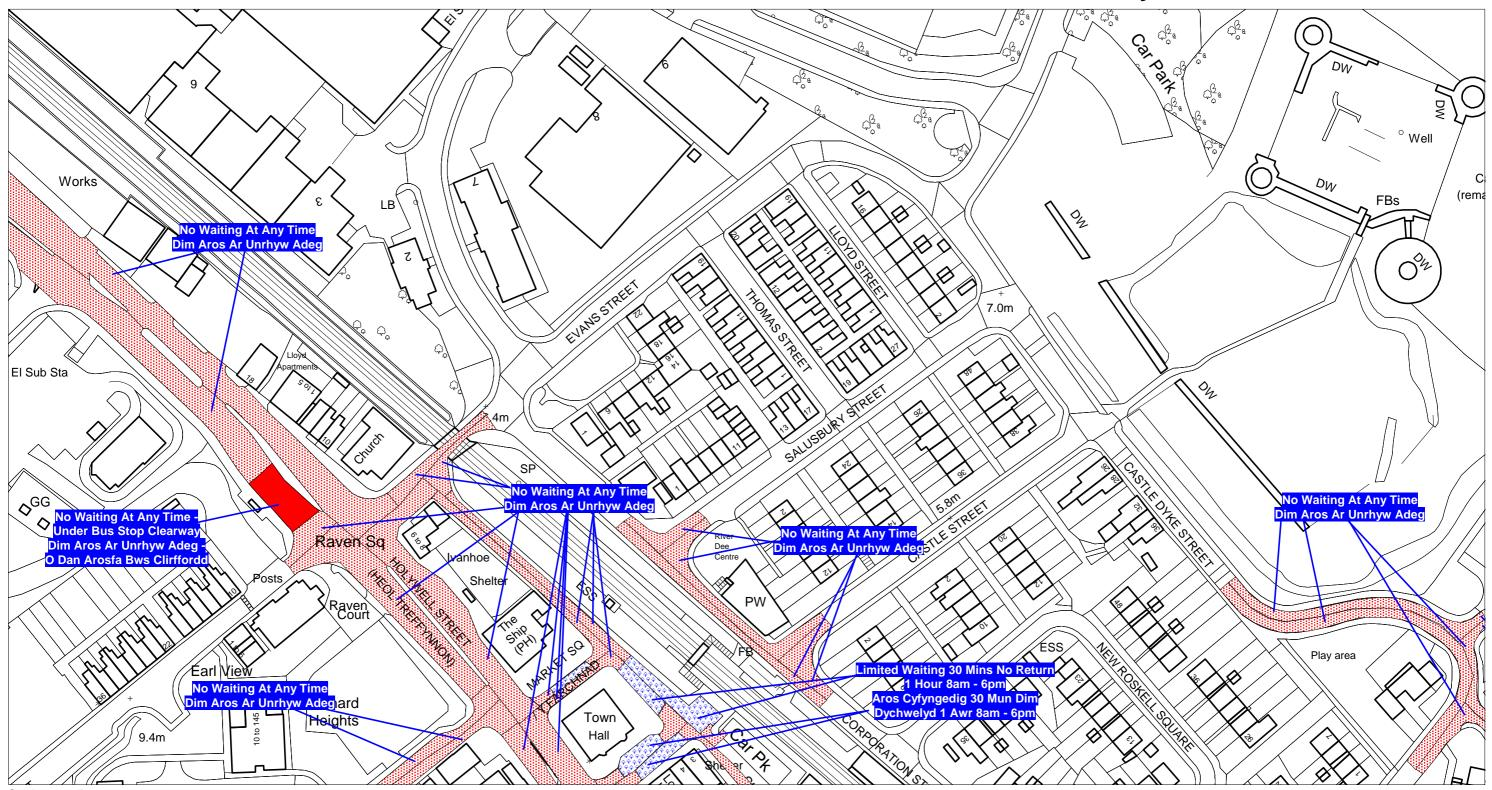
Gorchymyn Cyngor Sir Y Fflint (Gwahardd a Chyfyngu Aros a Llwytho a Mannau Parcio) (Gorfodi Sifil a Chydgyfnerthu) (Gwelliant 61) 202x Flintshire County Council Environment Directorate County Hall Mold CH7 6NF

Cyngor Sir Y Fflint Cyfarwyddiaeth yr Amgylchedd Neuadd Y Sir Yr Wyddgrug CH7 6NF AREA CODE: AL57 COD ARDAL: AL57



Sheet Revision No: 3 Rhif Adolgiad Y Ddalen: 3

Sheet active from: 29 June 2020 Dalen yn weithredol o: 29 Mehefin 2020



Scale: 1:1250 Graddfa: 1:1250

This map is reproduced from Ordnance Survey material with the permission of Ordnance Survey on behalf of the Controller of Her Majesty's Stationary Office ©Crown Copyright. Unauthorised reproduction infringes Crown Copyright and may lead to prosecution or civil proceedings. Licence No. 100023386

Atgynhyrchir y map hwn o ddeunydd yr Ordnance Survey gyda chaniatad yr Ordnance Survey ar ran Rheolwr Llyfrfa Ei Mawrhydi ©Hawlfraint y Goron. Mae atgynhyrchu heb ganiatad yn torri hawlfraint y Goron a gall hyn arwain at erlyniad neu achos sifil. Rhif trwydded 100023386

The Flintshire County Council (Prohibition and Restriction of Waiting and Loading and Parking Places) (Civil Enforcement and Consolidation) (Amendment No 39) Order 2020

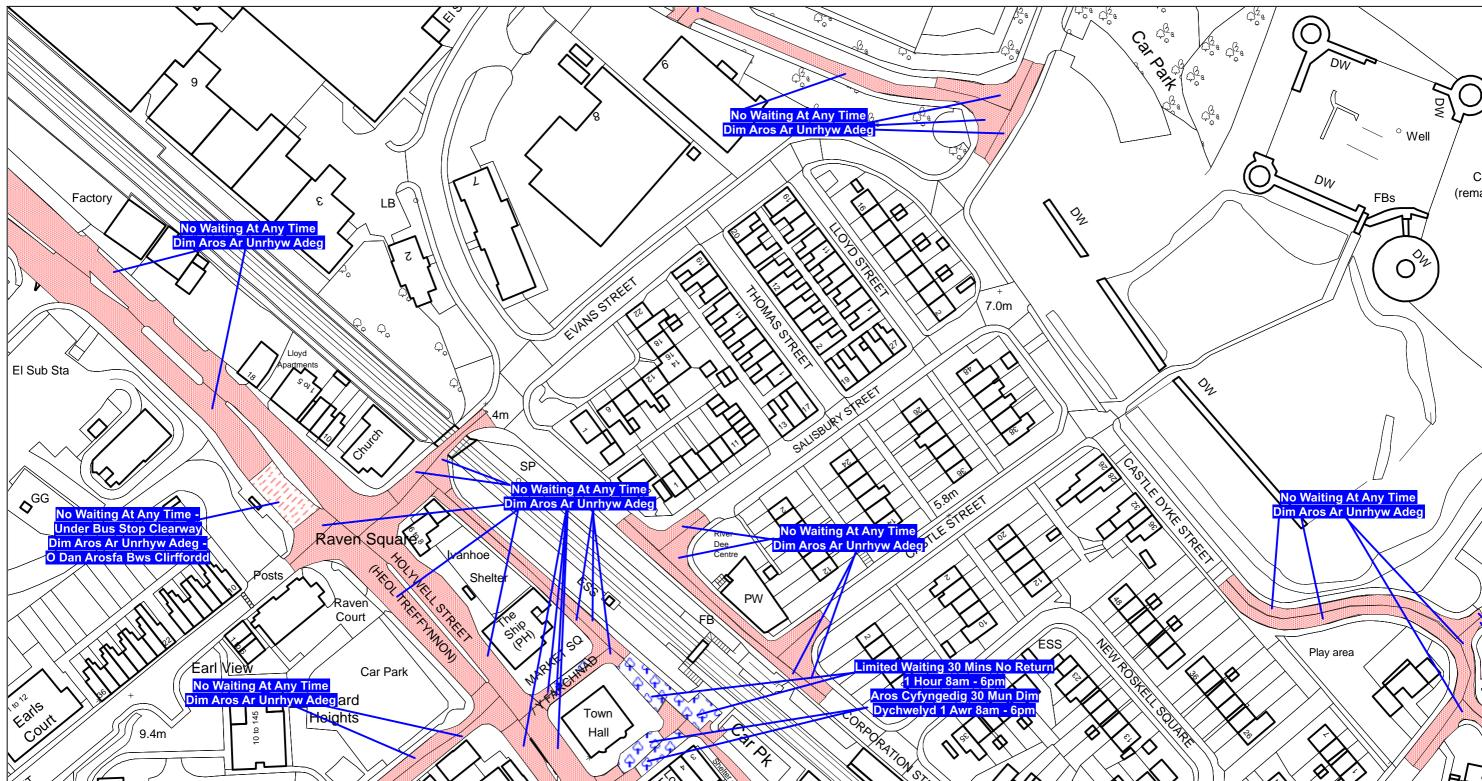
Gorchymyn Cyngor Sir Y Fflint (Gwahardd a Chyfyngu Aros a Llwytho a Mannau Parcio) (Gorfodi Sifil a Chydgyfnerthu) (Gwelliant 39) 2020 Flintshire County Council Environment Directorate County Hall Mold CH7 6NF

Cyngor Sir Y Fflint Cyfarwyddiaeth yr Amgylchedd Neuadd Y Sir Yr Wyddgrug CH7 6NF AREA CODE:AL57 COD ARDAL:AL57



Sheet Revision No: 4 Rhif Adolgiad Y Ddalen: 4

Sheet active from: xxxxxx 20xx Dalen yn weithredol o: xxxxxx 20xx



Scale: 1:1250 Graddfa: 1:1250

This map is reproduced from Ordnance Survey material with the permission of Ordnance Survey on behalf of the Controller of Her Majesty's Stationary Office ©Crown Copyright. Unauthorised reproduction infringes Crown Copyright and may lead to prosecution or civil proceedings. Licence No. 100023386

Atgynhyrchir y map hwn o ddeunydd yr Ordnance Survey gyda chaniatad yr Ordnance Survey ar ran Rheolwr Llyfrfa Ei Mawrhydi ©Hawlfraint y Goron. Mae atgynhyrchu heb ganiatad yn torri hawlfraint y Goron a gall hyn arwain at erlyniad neu achos sifil. Rhif trwydded 100023386

The Flintshire County Council (Prohibition and Restriction of Waiting and Loading and Parking Places) (Civil Enforcement and Consolidation) (Amendment 61) Order 202x

Gorchymyn Cyngor Sir Y Fflint (Gwahardd a Chyfyngu Aros a Llwytho a Mannau Parcio) (Gorfodi Sifil a Chydgyfnerthu) (Gwelliant 61) 202x Flintshire County Council Environment Directorate County Hall Mold CH7 6NF

Cyngor Sir Y Fflint Cyfarwyddiaeth yr Amgylchedd Neuadd Y Sir Yr Wyddgrug CH7 6NF

