#### **NOTICE OF PROPOSAL**

# The Flintshire County Council (A548 Sealand Road, Sealand) (40mph Speed Limit) Order 202x

The Flintshire County Council hereby gives notice that it proposes to make an Order under Section 84 of the Road Traffic Regulation Act 1984, and of all enabling powers, the effect of which will be:-

a) To impose a speed limit of 40mph on the length of road specified in the Schedule to this notice.

### SCHEDULE 40mph Speed Limit

### A548 Sealand Road, Sealand:

From a point 100 metres north west of its junction with Western Avenue, to the boundary of Flintshire with Chester West and Cheshire as shown on Map Schedule P15. The boundary being located 12 metres north west of its junction with Western Avenue, Blacon

A copy of the proposed Order, together with a plan showing the length of road to which the proposed Order relates and a statement of the Council's reasons for proposing to make the Order may be examined at Flintshire Connects, Wepre Drive, Connah's Quay CH5 4HA, during office hours or they may be may be viewed on our website at www.Flintshire.gov.uk > Resident > Roads, Streets and Travel > Traffic Regulation Orders or you can request a copy of the documents by emailing <a href="mailto:Streetscene@flintshire.gov.uk">Streetscene@flintshire.gov.uk</a> or by calling 01352701234.

Objections to the proposed Order, together with the grounds on which they are made should be sent in writing to the undersigned at the address below (quoting reference SS/JB/A548/40mph) by the Friday 22nd July 2022.

Kwiny

Katie Wilby, Chief Officer (Streetscene & Transportation), County Hall, Mold, Flintshire. CH7 6NF

Dated this Friday 1st day of July 2022

The Flintshire County Council (A548 Sealand Road, Sealand) (40mph Speed Limit) Order 202x

**ORDER** 

as within

Katie Wilby
Chief Officer (Streetscene & Transportation)
Flintshire County Council
County Hall
Mold
Flintshire
CH7 6NF

# The Flintshire County Council (A548 Sealand Road, Sealand) (40mph Speed Limit) Order 202x

The Flintshire County Council (hereinafter referred to as "the Council") in exercise of its powers under Section 84 of the Road Traffic Regulation Act 1984 (hereinafter referred to as the "Act of 1984") and all other enabling powers and after consultation with the Chief Officer of Police in accordance with Part III of Schedule 9 to the Act of 1984, hereby makes the following Order:

- 1. In this Order except where otherwise stated any reference in this Order to a numbered Article or Schedule is a reference to the Article or Schedule bearing that number in this Order
- 2. No person shall drive any motor vehicle at a speed exceeding 40 miles per hour on the length of road specified in the Schedule to this Order and on Map Schedule P15
- 3. The Interpretation Act 1978 shall apply for the interpretation of this Order as it applies for the interpretation of an Act of Parliament.
- 4. This Order shall come into operation on the xx<sup>th</sup> xx 202- and may be cited as The Flintshire County Council (A548 Sealand Road, Sealand) (40mph Speed Limit) Order 202x

### SCHEDULE 40mph Speed Limit

#### A548 Sealand Road, Sealand:

From a point 100 metres north west of its junction with Western Avenue, to the County boundary of Flintshire with Chester West and Cheshire as shown on Map Schedule P15. The boundary being located 12 metres north west of its junction with Western Avenue, Blacon

THE COMMON SEAL of FLINTSHIRE	)
COUNTY COUNCIL was hereunto affixed this xxth	)
day of xxxxxxxxx 20 in the presence of :-	)

CHAIR

**LEGAL SERVICES MANAGER** 

**CHIEF OFFICER (GOVERNANCE)** 

# The Flintshire County Council (A548 Sealand Road, Sealand) (40mph Speed Limit) Order 202x

#### STATEMENT OF REASONS FOR PROPOSING TO MAKE ORDER

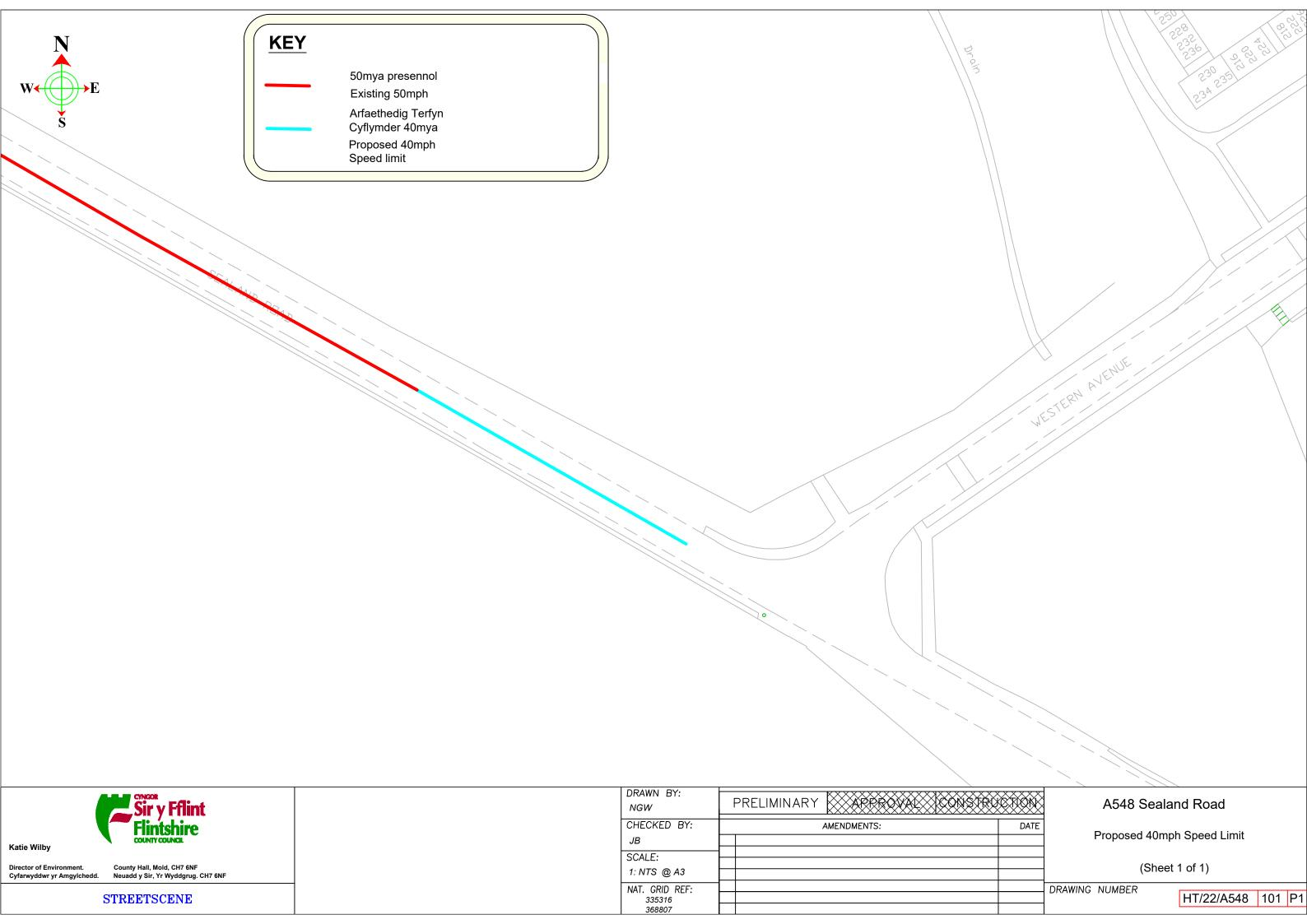
Following a request, a Speed Limit Assessment was undertaken on the length of A548 Sealand Road, Blacon, north west of its junction with Western Avenue, to the boundary of Flintshire with Chester West and Cheshire.

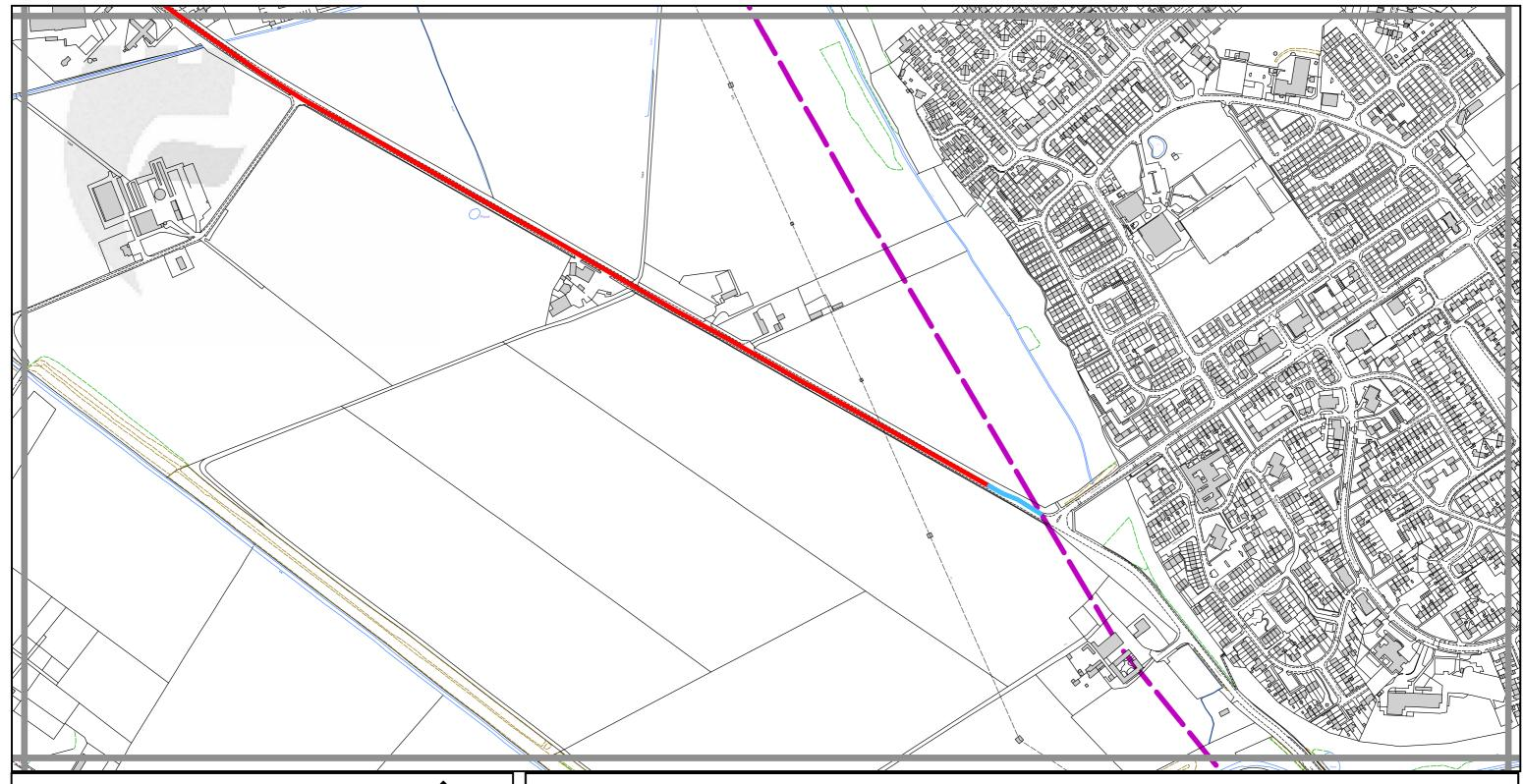
This assessment recommends the reduction of the existing 50mph speed limit to 40mph from a point 100 metres north west of its junction with Western Avenue Blacon, to the boundary of Flintshire with Chester West and Cheshire.

Safety concerns have been raised due to the existing Bus stop in this location and also the busy junction at Western Avenue.

The Authority continues its responsibility to consider the provision of the convenient and safe movement of motor vehicles and other traffic, and the proposed measures are aimed at ensuring that danger is minimised to road users as well as improving the amenities of the locality.

The proposals are detailed in the Public Notice and are contained in the proposed Draft Order.





This map is reproduced from Ordnance Survey material with the permission of Ordnance Survey on behalf of the Controller of Her Majesty's Stationery Office. © Crown Copyright.

Unauthorised reproduction infringes Crown Copyright and may lead to prosecution or civil proceedings. Licence number 100023386, Flintshire County Council, 2018.

Atgynhyrchir y map hwn o ddeunydd yr Ordnance Survey gyda chaniatâd yr Ordnance Survey ar ran Rheolwr Llyfrfa Ei Mawrhydi © Hawlfraint y Goron. Mae atgynhyrchu heb ganiatâd yn torri hawlfraint y Goron a gall hyn arwain at erlyniad neu achos sifil. Rhif trwydded 100023386, Cyngor Sir y Fflint 2018.



1:5000 Scale at A3 1:5000 Graddfa ar A3 THE FLINTSHIRE COUNTY COUNCIL (A548 Sealand Road, Sealand) (40mph Speed Limit) Order 20xx


GORCHYMYN CYNGOR SIR Y FFLINT (A548 Sealand Road, Sealand) (Terfyn Cyflymder 40mya) 20xx



Flintshire County Council, County Hall, Mold, Flintshire, CH7 6NB

Cyngor Sir y Fflint, Neuadd y Sir, Yr Wyddgrug, Sir y Fflint, CH7 6NB

## Legend / Eglurhad



Map tile

P15

Sheet Revision Number: Rhif Adolgiad Y Ddalen:

Sheet Active from: 00/00/202x Dalen yn weithredol o: