### **Notice of Making**

### THE FLINTSHIRE COUNTY COUNCIL

PLYMOUTH STREET, KINGSWAY, WOODLAND STREET, QUEENSWAY,
TALIESIN AVENUE, PIPPINS CLOSE, GRIFFITHS COURT, GARDEN WAY,
MOSTYN STREET, GLADSTONE STREET, LLEWELLYN STREET, MILL VIEW
ROAD, KING GEORGE STREET, ROWLEYS DRIVE, HEALTH STREET, BRIDGE
STREET, HENRIETTA STREET, ROWDEN STREET, SHOTTON LANE,
SHOTTON

### PROHIBITON OF WAITING AT ANY TIME, NO STOPPING AND REMOVAL OF WAITING AT ANY TIME.

Notice is hereby given that on the 8<sup>th</sup> September 2021, Flintshire County Council made an Order in exercise of its powers under the Road Traffic Regulation Act 1984, the Traffic Management Act 2004, Part IV of Schedule 9 and all other enabling powers, the effect of which will be to amend The Flintshire County Council (Prohibition and Restriction of Waiting and Loading and Parking Places) (Civil Enforcement and Consolidation) Order 2013 so as to introduce:

- (a) No Waiting At Any Time restrictions -:
- 1. At the junction of Plymouth Street with Kingsway.
- 2. At the junction of Plymouth Street with Woodland Street.
- 3. At the junction of Plymouth Street with Queensway.
- 4. At the junction of Plymouth Street with Taliesin Avenue.
- 5. At the junction of King George Street with Mostyn Street
- 6. At the junction of King George Street with Kingsway.
- 7. At the junction of King George Street with Pippins Close.
- 8. At the junction of King George Street with Queensway.
- 9. At the junction of King George Street with Taliesin Avenue.
- 10. At the junction of King George Street with Griffiths Court.
- 11. At the junction of Woodland Street with Garden Way.
- 12. At the junction of Woodland Street with Gladstone Street.
- 13. At the junction of Queensway with Llewellyn Street.
- 14. At the junction of Taliesin Avenue with Llewellyn Street.
- 15. At the junction of Taliesin Avenue with Mill View Road.
- 16. At various locations on both sides of King George Street, in the vicinity of Ysgol Ty Fynnon.
- 17. At various locations on both sides of Rowleys Drive, Shotton
- 18. At various locations on both sides of Health Street, Shotton
- 19. On the south westerly side of Bridge Street, Shotton
- 20. At the junction of Henrietta Street with Shotton Lane, Shotton
- (b) No Stopping on School Keep Clear markings 8 a.m. and 5 p.m. on Mondays to Fridays inclusive.
- 1. On King George Street, adjacent to Ysgol Ty Fynnon
- (c) And also the removal of No Waiting At Any Time restrictions:-

- 1. At various locations on both sides of Bridge Street, Shotton
- 2. On the north westerly side of Rowden Street, Shotton

In all other respects the present provisions of the 'The Flintshire County Council (Prohibition and Restriction of Waiting and Loading and Parking Places) (Civil Enforcement and Consolidation) Order 2013' will remain in force.

In the interests of safety during the COVID-19 Pandemic, should you wish to view a copy of this Notice, the Order which will come into operation on the 13th September 2021, plans showing the roads affected and a statement of the Council's reasons for the making of the Order it is advisable that you view them on our website at www.Flintshire.gov.uk > Resident > Roads, Streets and Travel > Traffic Regulation Orders or you can request a copy of the documents by emailing <a href="mailto:Streetscene@flintshire.gov.uk">Streetscene@flintshire.gov.uk</a> or calling 01352701234.

If you wish to question the validity of the Order or any of its provisions on the grounds that any requirements of the Act or any instruments made under it has not been complied with, you may, within 6 weeks from the date on which the Order is made, apply for the purpose to the High Court.

10

Katie Wilby,
Chief Officer (Streetscene and Transportation),
County Hall,
Mold,
Flintshire.
CH7 6NR.
Friday 10<sup>th</sup> September 2021.

### THE FLINTSHIRE COUNTY COUNCIL

PLYMOUTH STREET, KINGSWAY, WOODLAND STREET,
QUEENSWAY, TALIESIN AVENUE, PIPPINS CLOSE, GRIFFITHS
COURT, GARDEN WAY, MOSTYN STREET, GLADSTONE
STREET, LLEWELLYN STREET, MILL VIEW ROAD, KING
GEORGE STREET, ROWLEYS DRIVE, HEALTH STREET, BRIDGE
STREET, HENRIETTA STREET, ROWDEN STREET, SHOTTON
LANE, SHOTTON

(PROHIBITION AND RESTRICTION OF WAITING
AND LOADING AND PARKING PLACES)

(CIVIL ENFORCEMENT AND CONSOLIDATION) (AMENDMENT NO. 41) ORDER 2021

Katie Wilby,
Chief Officer (Streetscene & Transportation),
County Hall,
Mold,
Flintshire,
CH7 6NF

### THE FLINTSHIRE COUNTY COUNCIL

PLYMOUTH STREET, KINGSWAY, WOODLAND STREET, QUEENSWAY, TALIESIN AVENUE, PIPPINS CLOSE, GRIFFITHS COURT, GARDEN WAY, MOSTYN STREET, GLADSTONE STREET, LLEWELLYN STREET, MILL VIEW ROAD, KING GEORGE STREET, ROWLEYS DRIVE, HEALTH STREET, BRIDGE STREET, HENRIETTA STREET, ROWDEN STREET, SHOTTON LANE, SHOTTON

(PROHIBITION AND RESTRICTION OF WAITING

AND LOADING AND PARKING PLACES)

(CIVIL ENFORCEMENT AND CONSOLIDATION) (AMENDMENT NO. 41) ORDER 2021

Flintshire County Council in exercise of its powers under sections 1 (1), 2 (1)(2), 4 (2)(3) and Part IV of Schedule 9 of the Road Traffic Regulation Act 1984 ("the Act of 1984") as amended, the Traffic Management Act 2004 ("the 2004 Act") and of all other enabling powers and after consultation with the Chief Officer of Police in accordance with Part III of Schedule 9 to the Act of 1984, hereby makes the following Order:-

### SECTION 1 - PRELIMINARY

### Citation and commencement

- 1. This Order shall come into operation on the 13th September 2021 and may be cited as The Flintshire County Council PLYMOUTH STREET, KINGSWAY, WOODLAND STREET, QUEENSWAY, TALIESIN AVENUE, PIPPINS CLOSE, GRIFFITHS COURT, GARDEN WAY, MOSTYN STREET, GLADSTONE STREET, LLEWELLYN STREET, MILL VIEW ROAD, KING GEORGE STREET, ROWLEYS DRIVE, HEALTH STREET, BRIDGE STREET, HENRIETTA STREET, ROWDEN STREET, SHOTTON LANE, SHOTTON (Prohibition and Restriction of Waiting and Loading and Parking Places) (Civil Enforcement and Consolidation) (Amendment No. 41) Order 2021
- 2. With effect from the date set out in Article 1 above, Map Schedule AX73, Sheet Revision No: 3 replaces Map Schedule AX73 Sheet Revision 2 and Map Schedules AX74, AX75, AY74 and AY75 Sheet Revision No: 2, replaces Map Schedules AX74, AX75, AY74 and AY75 Sheet Revision No: 1 respectively and all other map schedules together with the before mentioned map schedules and plans referred to in the Schedules to this Order are incorporated into The Flintshire County Council

- (Prohibition and Restriction of Waiting and Loading and Parking Places) (Civil Enforcement and Consolidation) Order 2013.
- 3. The interpretation Act 1978 shall apply for the interpretation on this Order as it applies for the interpretation of an Act of Parliament
- 4. In this Order, except where otherwise stated, any reference to a numbered Article or Schedule is a reference to the Article or Schedule bearing that number and any reference to a plan is reference to a plan incorporated in to this order.

## SCHEDULE 1 No Waiting At Any Time restrictions Shotton

Road Name	Мар	Sheet Revision
	Schedule	
Plymouth Street	AX76	1 .
	AX75	2 (which revokes revision Sheet 1 from the 2013 Order)
Kingsway	AX75	2 (which revokes revision Sheet 1 from the 2013 Order)
Woodland Street	AX75	2 (which revokes revision Sheet 1 from the 2013 Order)
Queensway	AX75	2 (which revokes revision Sheet 1 from the 2013 Order)
Taliesin Avenue	AX76	1
	AX75	2 (which revokes revision Sheet 1 from the 2013 Order)
Mostyn Street	AY75	2 (which revokes revision Sheet 1 from the 2013 Order)
King George Street	AY75	2 (which revokes revision Sheet 1 from the 2013 Order)
	AX76	1
	AX75	2 (which revokes revision Sheet 1 from the 2013 Order)
Pippins Close	AX75	2 (which revokes revision Sheet 1 from the 2013 Order)
Griffiths Court	AX76	1
Garden Way	AX75	2 (which revokes revision Sheet 1 from the 2013 Order)
Gladstone Street	AX75	2 (which revokes revision Sheet 1 from the 2013 Order)
Llewellyn Street	AX76	1
Mill View Road	AX75	2 (which revokes revision Sheet 1 from the 2013 Order)

Rowleys Drive	AY75	2 (which revokes revision Sheet 1 from the 2013 Order)
Health Street	AY75	2 (which revokes revision Sheet 1 from the 2013 Order)
	AY74	2 (which revokes revision Sheet 1 from the 2013 Order)
Bridge Street	AX74	2 (which revokes revision Sheet 1 from the 2013 Order)
	AX73	3 (which revokes revision Sheet 2 from the 2013 Order)
Henrietta Street	AY76	
Shotton Lane	AY76	1

# SCHEDULE 2 No Stopping on School Keep Clear markings 8 a.m. and 5 p.m. on Mondays to Fridays inclusive. Shotton

Road Name	Map Schedule	Sheet Revision
King George Street	AX76	1

### SCHEDULE 3 Removal of No Waiting At Any Time restrictions Shotton

Road Name	Мар	Sheet Revision
	Schedule	
Bridge Street	AX74	2 (which revokes revision Sheet 1 from the 2013 Order)
	AX73	3 (which revokes revision Sheet 2 from the 2013 Order)
Rowden Street	AX74	2 (which revokes revision Sheet 1 from the 2013 Order)

THE COMMON SEAL of

FLINTSHIRE COUNTY COUNCIL

was hereunto affixed

this 8th day of September 2021

in the presence of:-

CHAIRMAN

LEGAL SERVICES MANAGER

**CHIEF OFFICER (GOVERNANCE)** 



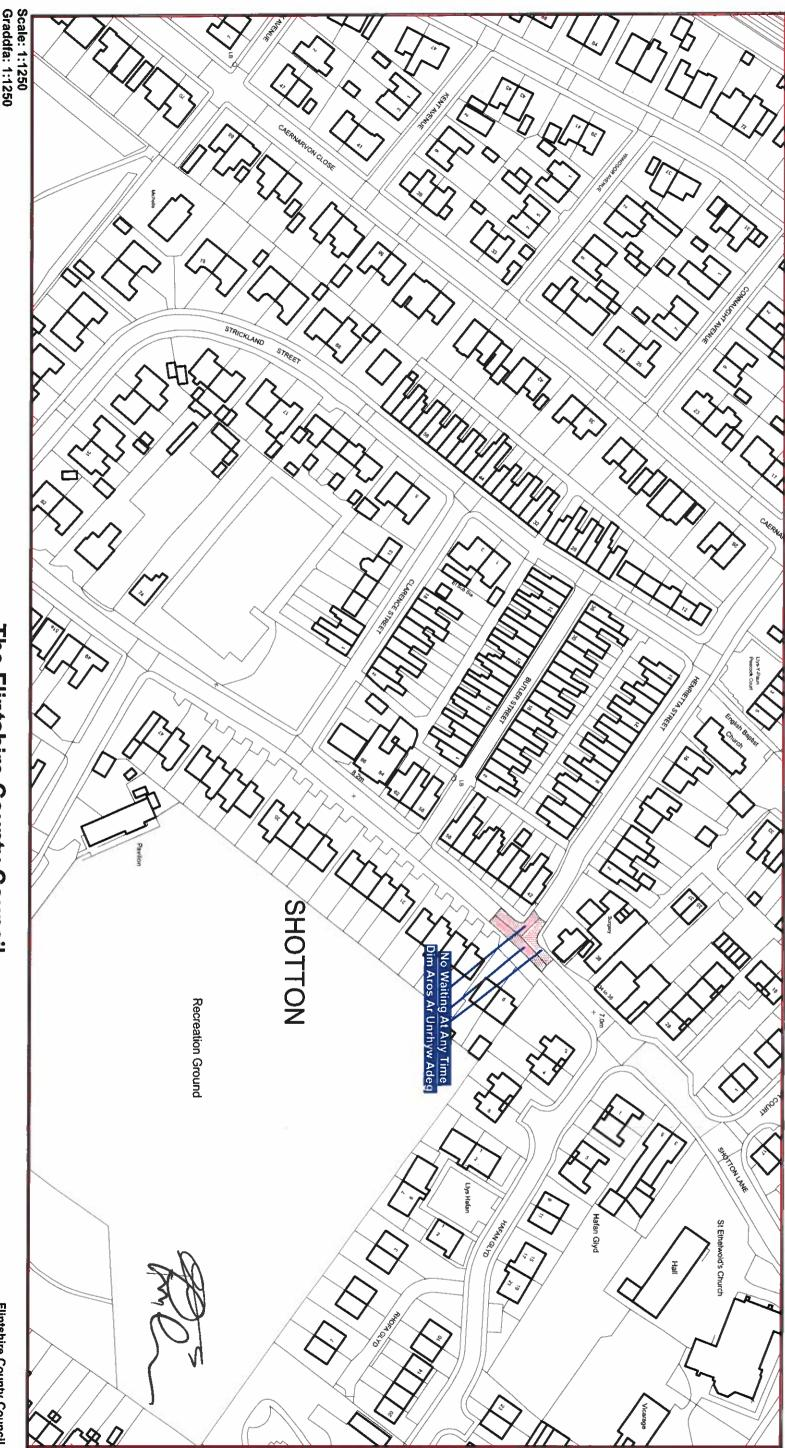
AREA CODE: AY76 COD ARDAL: AY76



Sheet Revision No: 1 hif Adolgiad Y Ddalen: 1

Rhif Adolgiad Y Ddalen: 1

Sheet active from: 13 September 2021 Dalen yn weithredol o: 13 Medi 2021



Atgynhyrchir y map hwn o ddeunydd yr Ordnance Survey gyda chaniatad yr Ordnance Survey ar ran Rheolwr Llyfrfa Ei Mawrhydi @Hawlfraint y Goron. Mae atgynhyrchu heb ganiatad yn torri hawlfraint y Goron a gall hyn arwain at erlyniad neu achos sifil. Rhif trwydded 100023386

This map is reproduced from Ordnance Survey material with the permission of Ordnance Survey on behalf of the Controller of Her Majesty's Stationary Office ©Crown Copyright. Unauthorised reproduction infringes Crown Copyright and may lead to prosecution or civil proceedings. Licence No. 100023386

The Flintshire County Council (Prohibition and Restriction of Waiting and Loading and Parking Places) (Civil Enforcement and Consolidation) (Amendment No 41) Order 2021

Gorchymyn Cyngor Sir Y Fflint (Gwahardd a Chyfyngu Aros a Llwytho a Mannau Parcio) (Gorfodi Sifil a Chydgyfnerthu) (Gwelliant 41) 2021

Cyngor Sir Y Fflint Cyfarwyddiaeth yr Amgylchedd Neuadd Y Sir Yr Wyddgrug CH7 6NF

Flintshire County Council Environment Directorate

County Hall Mold CH7 6NF

AREA CODE: AY75
COD ARDAL: AY75



Sheet Revision No: 2 Rhif Adolgiad Y Ddalen: 2

t active from: 13 September 202:

Sheet active from: 13 September 2021 Dalen yn weithredol o: 13 Medi 2021



Atgynhyrchir y map hwn o ddeunydd yr Ordnance Survey gyda chaniatad yr Ordnance Survey ar ran Rheolwr Llyfrfa Ei Mawrhydi ©Hawlfraint y Goron. Mae atgynhyrchu heb ganiatad yn torri hawlfraint y Goron a gall hyn arwain at erlyniad neu achos sifil. Rhif trwydded 100023386

This map is reproduced from Ordnance Survey material with the permission of Ordnance Survey on behalf of the Controller of Her Majesty's Stationary Office ©Crown Copyright. Unauthorised reproduction infringes Crown Copyright and may lead to prosecution or civil proceedings. Licence No. 100023386

Graddfa: 1:1250

(Prohibition and Restriction of Waiting and Loading and Parking Places) Civil Enforcement and Consolidation) (Amendment No 41) Order 2021 The Flintshire County Council

Gorchymyn Cyngor Sir Y Fflint (Gwahardd a Chyfyngu Aros a Llwytho a Mannau Parcio) (Gorfodi Sifil a Chydgyfnerthu) (Gwelliant 41) 2021

Flintshire County Council
Environment Directorate
County Hall
Mold
CH7 6NF

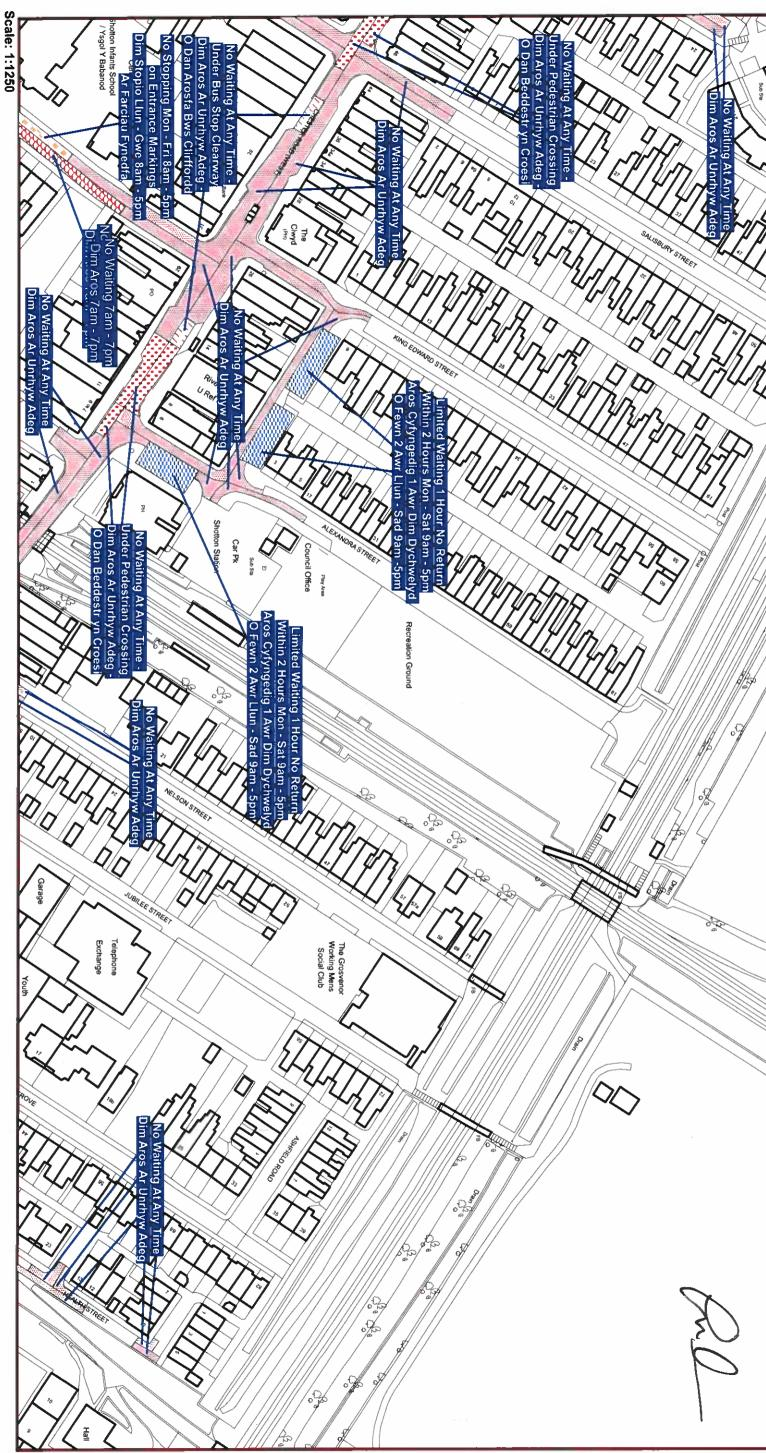
AREA CODE: AY74 COD ARDAL: AY74



Rhif Adolgiad Y Ddalen: 2 Sheet Revision No: 2

Sheet active from: 13 September 2021

Dalen yn weithredol o: 13 Medi 2021



Graddfa: 1:1250

This map is reproduced from Ordnance Survey material with the permission of Ordnance Survey on behalf of the Controller of Her Majesty's Stationary Office @Crown Copyright. Unauthorised reproduction infringes Crown Copyright and may lead to prosecution or civil proceedings. Licence No. 100023386

Atgynhyrchir y map hwn o ddeunydd yr Ordnance Survey gyda chaniatad yr Ordnance Survey ar ran Rheolwr Llyfrfa Ei Mawrhydi @Hawlfraint y Goron. Mae atgynhyrchu heb ganiatad yn torri hawlfraint y Goron a gall hyn arwain at erlyniad neu achos sifil. Rhif trwydded 100023386

The Flintshire County Council

(Prohibition and Restriction of Waiting and Loading and Parking Places) (Civil Enforcement and Consolidation) (Amendment No 41) Order 2021

(Gwahardd a Chyfyngu Aros a Llwytho a Mannau Parcio) Gorchymyn Cyngor Sir Y Fflint

(Gorfodi Sifil a Chydgyfnerthu) (Gwelliant 41) 2021

Flintshire County Council
Environment Directorate
County Hall
Mold

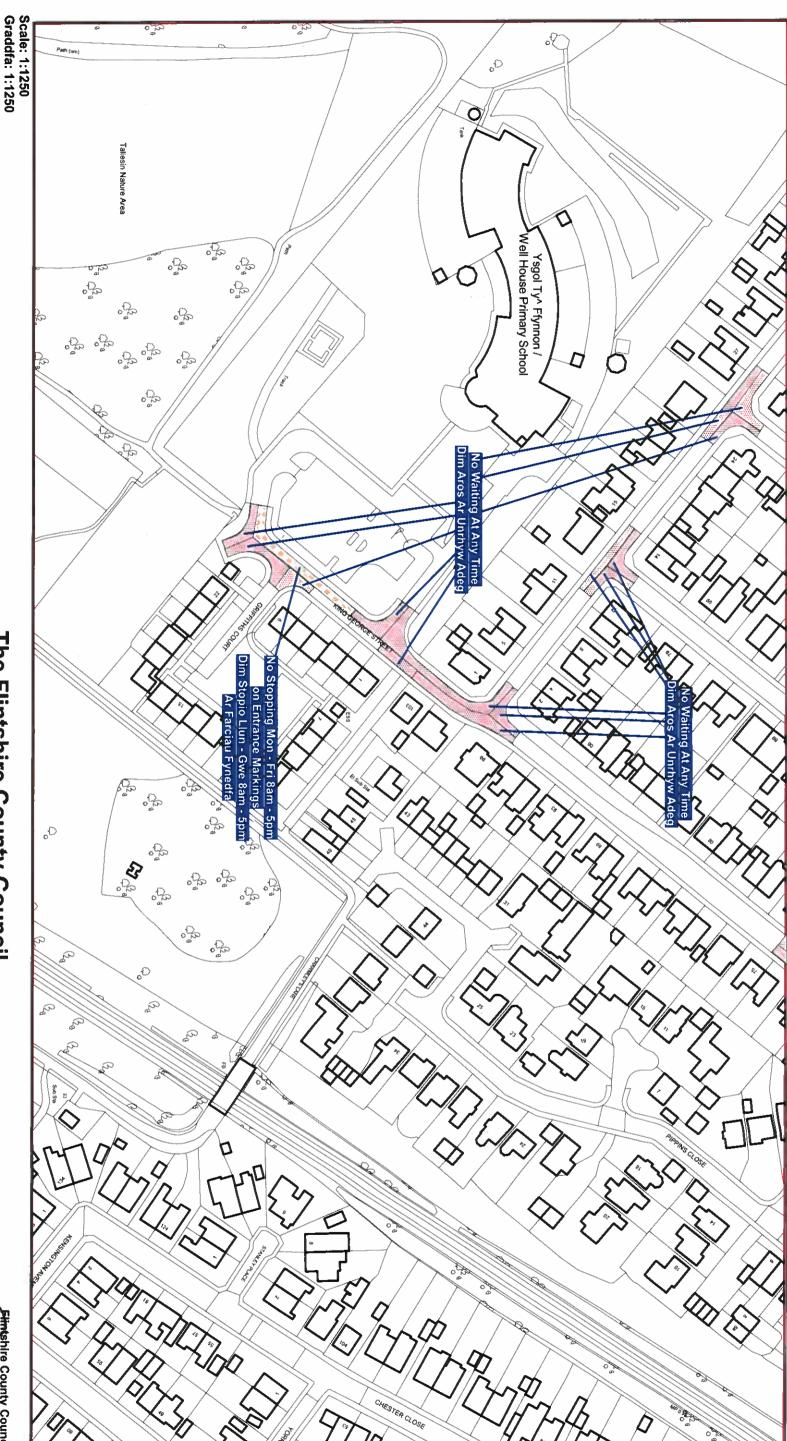
CH7 6NF

COD ARDAL: AX76 **AREA CODE: AX76** 



Rhif Adolgiad Y Ddalen: 1 **Sheet Revision No: 1** 

Sheet active from: 13 September 2021 Dalen y n weithredol o: 13 Medi 2021



Atgynhyrchir y map hwn o ddeunydd yr Ordnance Survey gyda chaniatad yr Ordnance Survey ar ran Rheolwr Llyfrfa Ei Mawrhydi @Hawlfraint y Goron. Mae atgynhyrchu heb ganiatad yn torri hawlfraint y Goron a gall hyn arwain at erlyniad neu achos sifil. Rhif trwydded 100023386

This map is reproduced from Ordnance Survey material with the permission of Ordnance Survey on behalf of the Controller of Her Majesty's Stationary Office @Crown Copyright. Unauthorised reproduction infringes Crown Copyright and may lead to prosecution or civil proceedings. Licence No. 100023386

The Flintshire County Council

(Prohibition and Restriction of Waiting and Loading and Parking Places) (Civil Enforcement and Consolidation) (Amendment No 41) Order 2021

Gorchymyn Cyngor Sir Y Fflint

Emyloniment Directorate
County Hall
County Hall
CH7 6NF

Cyngor Sir Y Fflint Cyfarwyddiaeth yr Amgylchedd Neuadd Y Sir Yr Wyddgrug CH7 6NF

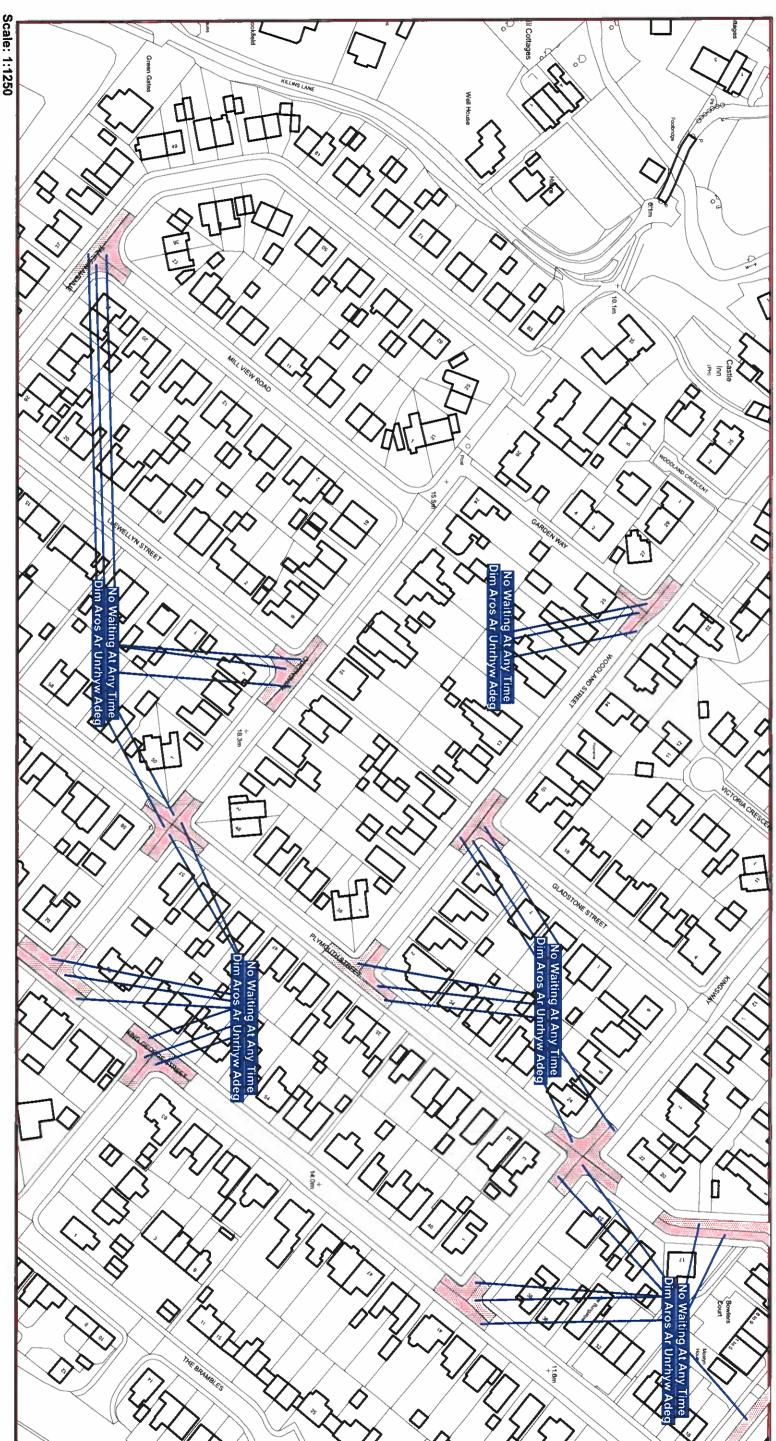
(Gwahardd a Chyfyngu Aros a Llwytho a Mannau Parcio) (Gorfodi Sifil a Chydgyfnerthu) (Gwelliant 41) 2021

**AREA CODE: AX75** COD ARDAL: AX75



Rhif Adolgiad Y Ddalen: 2 **Sheet Revision No: 2** 

Sheet active from: 13 September 2021 Dalen yn weithredol o: 13 Medi 2021



Scale: 1:1250 Graddfa: 1:1250

This map is reproduced from Ordnance Survey material with the permission of Ordnance Survey on behalf of the Controller of Her Majesty's Stationary Office ©Crown Copyright. Unauthorised reproduction infringes Crown Copyright and may lead to prosecution or civil proceedings. Licence No. 100023386

Atgynhyrchir y map hwn o ddeunydd yr Ordnance Survey gyda chaniatad yr Ordnance Survey ar ran Rheolwr Llyfrfa Ei Mawrhydl ©Hawlfraint y Goron. Mae atgynhyrchu heb ganlatad yn torri hawlfraint y Goron a gall hyn arwain at erlyniad neu achos sifil.

The Flintshire County Council

(Prohibition and Restriction of Waiting and Loading and Parking Places) Civil Enforcement and Consolidation) (Amendment No 41) Order 2021

(Gwahardd a Chyfyngu Aros a Llwytho a Mannau Parcio) (Gorfodi Sifil a Chydgyfnerthu) (Gwelliant 41) 2021 Gorchymyn Cyngor Sir Y Fflint

> Flintshire County Council Environment Directorate County Hall Mold CH7 6NF

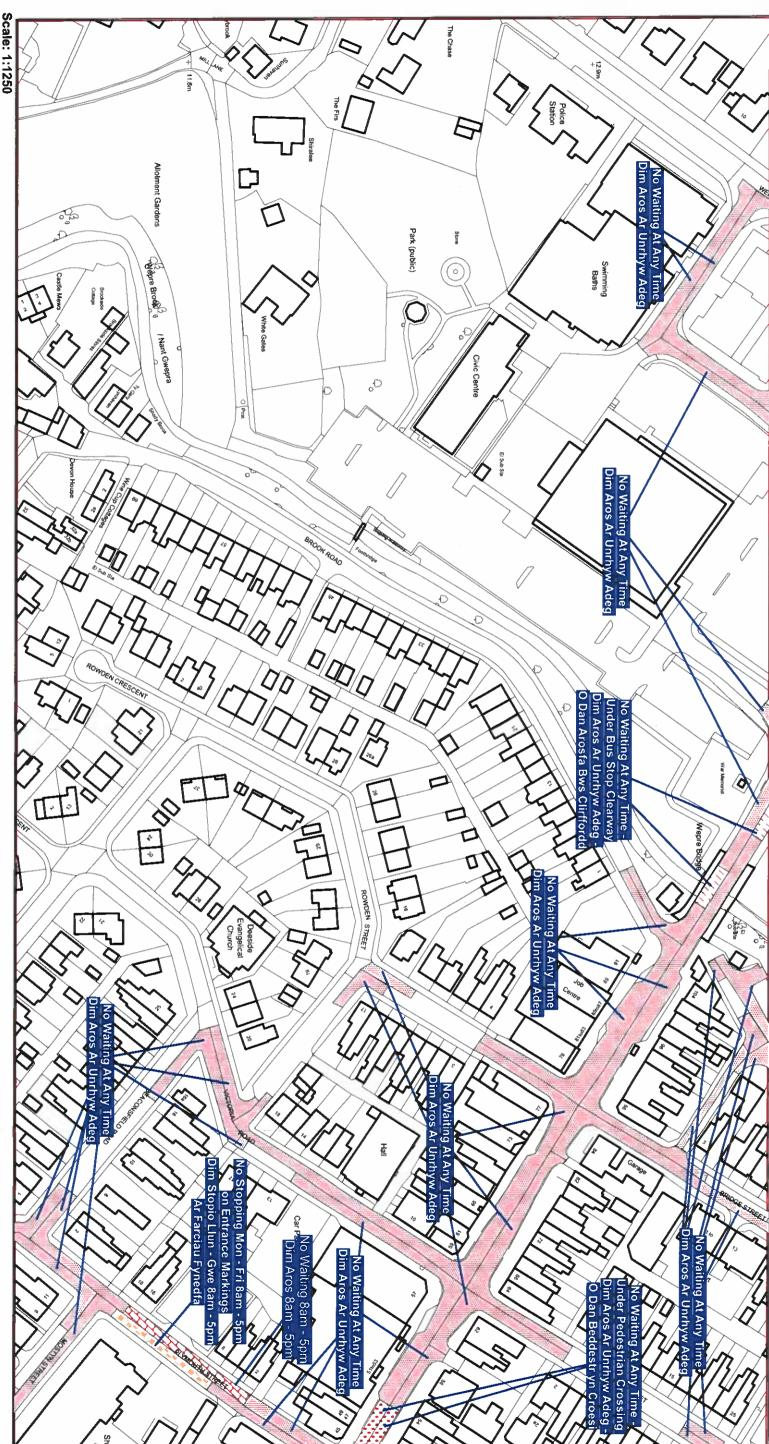
**COD ARDAL: AX74** AREA CODE: AX74



Rhif Adolgiad Y Ddalen: 2 **Sheet Revision No: 2** 

Sheet active from: 13 September 2021

Dalen yn weithredol o: 13 Medi 2021



Atgynhyrchir y map hwn o ddeunydd yr Ordnance Survey gyda chaniatad yr Ordnance Survey ar ran Rheolwr Llyfrfa Ei Mawrhydi ©Hawlfraint y Goron. Mae atgynhyrchu heb ganiatad yn torri hawlfraint y Goron a gall hyn arwain at erlyniad neu achos sifil. Rhif trwydded 100023386

This map is reproduced from Ordnance Survey material with the permission of Ordnance Survey on behalf of the Controller of Her Majesty's Stationary Office ©Crown Copyright. Unauthorised reproduction infringes Crown Copyright and may lead to prosecution or civil proceedings. Licence No. 100023386

Graddfa: 1:1250

(Prohibition and Restriction of Waiting and Loading and Parking Places) (Civil Enforcement and Consolidation) (Amendment No 41) Order 2021

The Flintshire County Council

(Gwahardd a Chyfyngu Aros a Llwytho a Mannau Parcio) (Gorfodi Sifil a Chydgyfnerthu) (Gwelliant 41) 2021 Gorchymyn Cyngor Sir Y Fflint

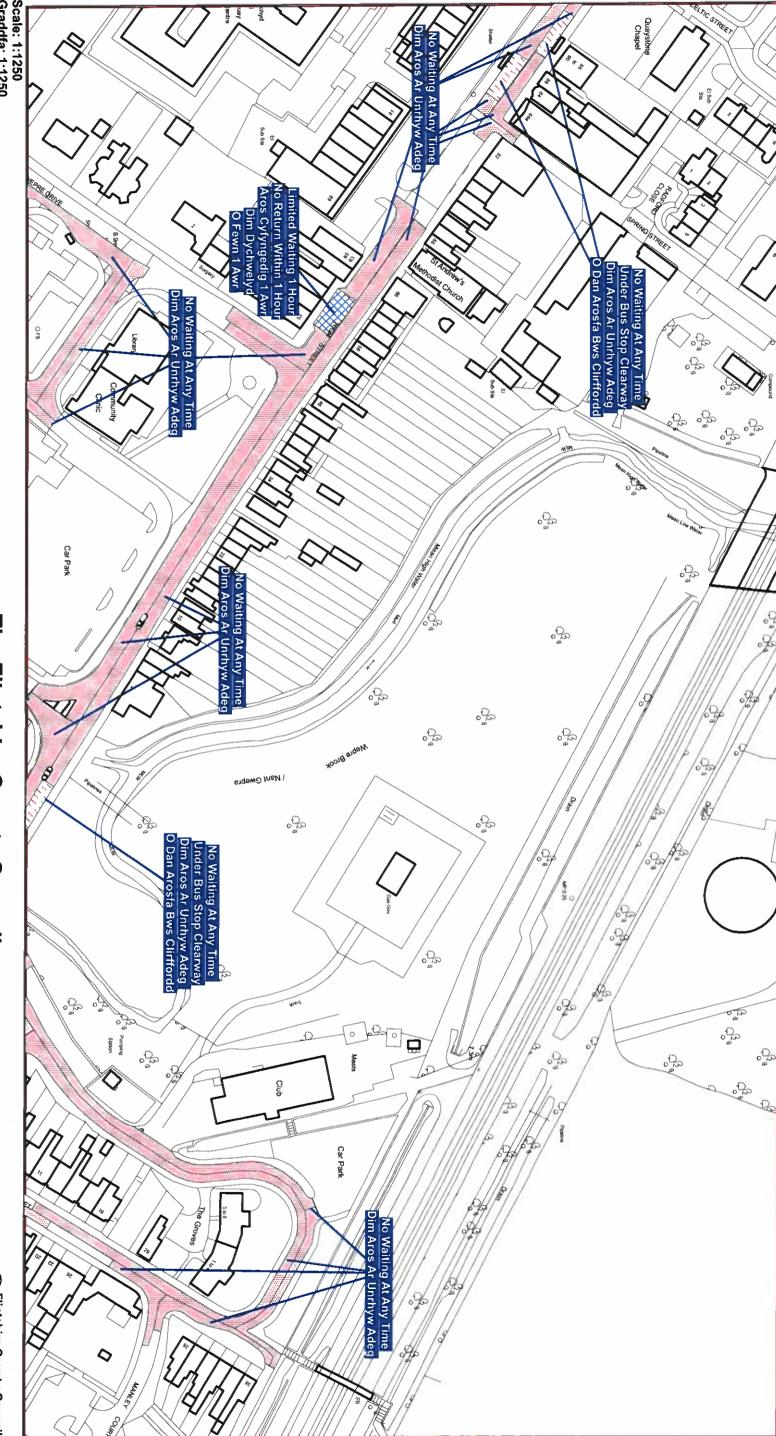
Cyngor Sir Y Fflint Cyfarwyddiaeth yr Amgylchedd Neuadd Y Sir Yr Wyddgrug CH7 6NF Flintshire County Council
Environment Directorate
County Hall
Mold
CH7 6NF

**COD ARDAL: AX73** AREA CODE: AX73



Rhif Adolgiad Y Ddalen: 3 **Sheet Revision No: 3** 

Sheet acti Dalen yn weithredol o: 13 Medi 2021 ve from: 13 September 2021



Graddfa: 1:1250

Atgynhyrchir y map hwn o ddeunydd yr Ordnance Survey gyda chaniatad yr Ordnance Survey ar ran Rheolwr Llyfrfa Ei Mawrhydi @Hawlfraint y Goron. Mae atgynhyrchu heb ganiatad yn torri hawlfraint y Goron a gall hyn arwain at erlyniad neu achos sifil. Rhif trwydded 100023386 This map is reproduced from Ordnance Survey material with the permission of Ordnance Survey on behalf of the Controller of Her Majesty's Stationary Office @Crown Copyright. Unauthorised reproduction infringes Crown Copyright and may lead to prosecution or civil proceedings. Licence No. 100023386

The Flintshire County Council

(Prohibition and Restriction of Waiting and Loading and Parking Places) Civil Enforcement and Consolidation) (Amendment No 41) Order 2021

(Gwahardd a Chyfyngu Aros a Llwytho a Mannau Parcio)

Gorchymyn Cyngor Sir Y Fflint

(Gorfodi Sifil a Chydgyfnerthu) (Gwelliant 41)

2021

Fliatshire County Council Environment Directorate County Hall Mold CH7 6NF

### THE FLINTSHIRE COUNTY COUNCIL

PLYMOUTH STREET, KINGSWAY, WOODLAND STREET, QUEENSWAY, TALIESIN AVENUE, PIPPINS CLOSE, GRIFFITHS COURT, GARDEN WAY, MOSTYN STREET, GLADSTONE STREET, LLEWELLYN STREET, MILL VIEW ROAD, KING GEORGE STREET, ROWLEYS DRIVE, HEALTH STREET, BRIDGE STREET, HENRIETTA STREET, ROWDEN STREET, SHOTTON LANE, SHOTTON

### PROPOSED PROHIBITON OF WAITING, PROHIBITON OF WAITING AT ANY TIME, NO STOPPING, LIMITED WAITING AND REMOVAL OF WAITING AT ANY TIME.

### Statement of Reasons for Proposing to make the Order

A successful bid was made to the Welsh Government and as such Flintshire County Council have been successful in obtaining funding to implement substantial safety measures to address congestion and reduce unnecessary vehicle movements experienced along the routes to Ysgol Croes Atti and Ysgol Ty Fynnon.

The Introduction of proposed prohibition of waiting and waiting at any time and no stopping, will improve safety for pedestrians and all road users through the removal of parked vehicles at key locations, whilst also improving traffic flow around Shotton. It will also ensure access is maintained for residents, prevent obstruction, maintain visibility at the junctions and also to ensure that the junctions are not obstructed by parked vehicles.

Parking at junctions, regardless of the presence of yellow lines, is an offence and the restrictions provide a visual deterrent to reinforce this message. At present, should vehicles be parked within 10 metres of a junction, an act of criminality may be committed and would therefore be subject to enforcement action by North Wales Police. Furthermore the Highway Code states that vehicles should not park near or on a junction as they may cause obstruction and compromise safety for all road users.

The County Council continues its responsibility to consider the provision of convenient and safe movement of motor vehicles and other traffic, and the proposed measures are aimed at ensuring that danger is minimised to vulnerable road users aswell as improving the amenities of the locality.

Flintshire County Council propose to remove parking restrictions on Bridge Street and Rowden Street in Shotton to create parking provision.

The proposals are detailed in the Public Notice and in the proposed Order

Stephen O Jones,

Chief Officer (Streetscene & Transportation), County Hall, Mold, CH7 6NF Flintshire. Friday 22nd January 2021.

