## **Notice of Making**

## FLINTSHIRE COUNTY COUNCIL

## FFORDD OWEN, FFORDD GWYNEDD, FFORDD GLYNDWR, FFORDD EDWIN HIGH STREET, CONNAH'S QUAY ROAD AND ST PETERS PARK, NORTHOP

## PROHIBITION OF WAITING AT ANY TIME

Notice is hereby given that on the 24<sup>th</sup> November 2021, Flintshire County Council made an Order in exercise of its powers under the Road Traffic Regulation Act 1984, the Traffic Management Act 2004, Part IV of Schedule 9 and all other enabling powers, the effect of which will be to amend The Flintshire County Council (Prohibition and Restriction of Waiting and Loading and Parking Places) (Civil Enforcement and Consolidation) Order 2013 so as to introduce:

- 1. 'No Waiting At Any Time' restrictions-:
- a. At the junction of Ffordd Owen with St Peters Park, Northop.
- b. At the junction of Ffordd Owen with Ffordd Edwin, Northop.
- c. At the junctions of Ffordd Edwin with Ffordd Gwynedd, Northop.
- d. At the junction of Ffordd Glwyndr with High Street, Northop
- e. At the junction of Ffordd Glwyndr with Ffordd Edwin, Northop
- f. At various locations on both sides of High Street, Northop.
- g. At various locations on both sides of Ffordd Glyndwr, Northop.
- h. At the junction of High Street with Connahs Quay Road.

In all other respects the present provisions of the 'The Flintshire County Council (Prohibition and Restriction of Waiting and Loading and Parking Places) (Civil Enforcement and Consolidation) Order 2013' will remain in force.

In the interests of safety during the COVID-19 Pandemic, should you wish to view a copy of this Notice, the Order which will come into operation on the 6<sup>th</sup> December 2021, plans showing the roads affected and a statement of the Council's reasons for the making of the Order, it is advisable that you view them on our website at www.Flintshire.gov.uk > Resident > Roads, Streets and Travel > Traffic Regulation Orders or you can request a copy of the documents by emailing <a href="mailto:Streetscene@flintshire.gov.uk">Streetscene@flintshire.gov.uk</a> or calling 01352701234.

If you wish to question the validity of the Order or any of its provisions on the grounds that any requirements of the Act or any instruments made under it has not been complied with, you may, within 6 weeks from the date on which the Order is made, apply for the purpose to the High Court

Kwilly

Katie Wilby, Chief Officer (Streetscene and Transportation), County Hall, Mold, Flintshire. CH7 6NR.

# THE FLINTSHIRE COUNTY COUNCIL FFORDD OWEN, FFORDD GWYNEDD, FFORDD GLYNDWR, FFORDD EDWIN HIGH STREET, ST PETERS PARK AND CONNAHS QUAY ROAD, NORTHOP (PROHIBITION AND RESTRICTION OF WAITING AND LOADING AND PARKING PLACES)

(CIVIL ENFORCEMENT AND CONSOLIDATION) (AMENDMENT NO. 41) ORDER 2021

Katie Wilby,
Chief Officer (Streetscene & Transportation),
County Hall,
Mold,
Flintshire,
CH7 6NF

## THE FLINTSHIRE COUNTY COUNCIL

## FFORDD OWEN, FFORDD GWYNEDD, FFORDD GLYNDWR, FFORDD EDWIN HIGH STREET, ST PETERS PARK AND CONNAHS QUAY ROAD, NORTHOP (PROHIBITION AND RESTRICTION OF WAITING AND LOADING AND PARKING PLACES)

(CIVIL ENFORCEMENT AND CONSOLIDATION) (AMENDMENT NO. 41) ORDER 2021

Flintshire County Council in exercise of its powers under Sections 1 (1), 2 (1)(2), 4 (2)(3) and Part IV of Schedule 9 of the Road Traffic Regulation Act 1984 ("the Act of 1984") as amended, the Traffic Management Act 2004 ("the 2004 Act") and of all other enabling powers and after consultation with the Chief Officer of Police in accordance with Part III of Schedule 9 to the Act of 1984, hereby makes the following Order:-

## SECTION 1 - PRELIMINARY

## Citation and commencement

- 1. This Order shall come into operation on the 6th December 2021 and may be cited as FFORDD OWEN, FFORDD GWYNEDD, FFORDD GLYNDWR, FFORDD EDWIN HIGH STREET, ST PETERS PARK AND CONNAHS QUAY ROAD, NORTHOP, (Prohibition and Restriction of Waiting and Loading and Parking Places) (Civil Enforcement and Consolidation) (Amendment No 41) Order 2021.
- With effect from the date set out in Article 1 above, Map Schedule AL76 and AK76 Sheet Revision No: 2, replaces Map Schedule AL76 and AK76 Sheet Revision No: 1, respectively and all other map schedules together with the before mentioned Map Schedules and plans referred to in the Schedules to this Order are incorporated into The Flintshire County Council (Prohibition and Restriction of Waiting and Loading and Parking Places) (Civil Enforcement and Consolidation) Order 2013.
- 3. The interpretation Act 1978 shall apply for the interpretation on this Order as it applies for the interpretation of an Act of Parliament.

4. In this Order, except where otherwise stated, any reference to a numbered Article or Schedule is a reference to the Article or Schedule bearing that number and any reference to a plan is reference to a plan incorporated in to this order.

## SCHEDULE No Waiting At Any Time Northop

Road Name	Map Schedule	Sheet Revision
Ffordd Owen	AK76	2 (which revokes revision Sheet 1 from the 2013 Order)
	AL76	2 (which revokes revision Sheet 1 from the 2013 Order)
Ffordd Gwynedd	AL76	2 (which revokes revision Sheet 1 from the 2013 Order)
Ffordd Glyndwr	AL76	2 (which revokes revision Sheet 1 from the 2013 Order)
	AK76	2 (which revokes revision Sheet 1 from the 2013 Order)
Ffordd Edwin	AL76	2 (which revokes revision Sheet 1 from the 2013 Order)
High Street	AL76	2 (which revokes revision Sheet 1 from the 2013 Order)
St Peters Park	AL75	1
	AL76	2 (which revokes revision Sheet 1 from the 2013 Order)
Connahs Quay	AK76	2 (which revokes revision Sheet 1 from the 2013 Order)
Road	AL76	2 (which revokes revision Sheet 1 from the 2013 Order)

THE COMMON SEAL of )

FLINTSHIRE COUNTY COUNCIL

was hereunto affixed )

this 24<sup>th</sup> day of November 2021

in the presence of:-



LEGAL SERVICES MANAGER

**CHIEF OFFICER (GOVERNANCE)** 



**AREA CODE: AL76** COD ARDAL: AL76

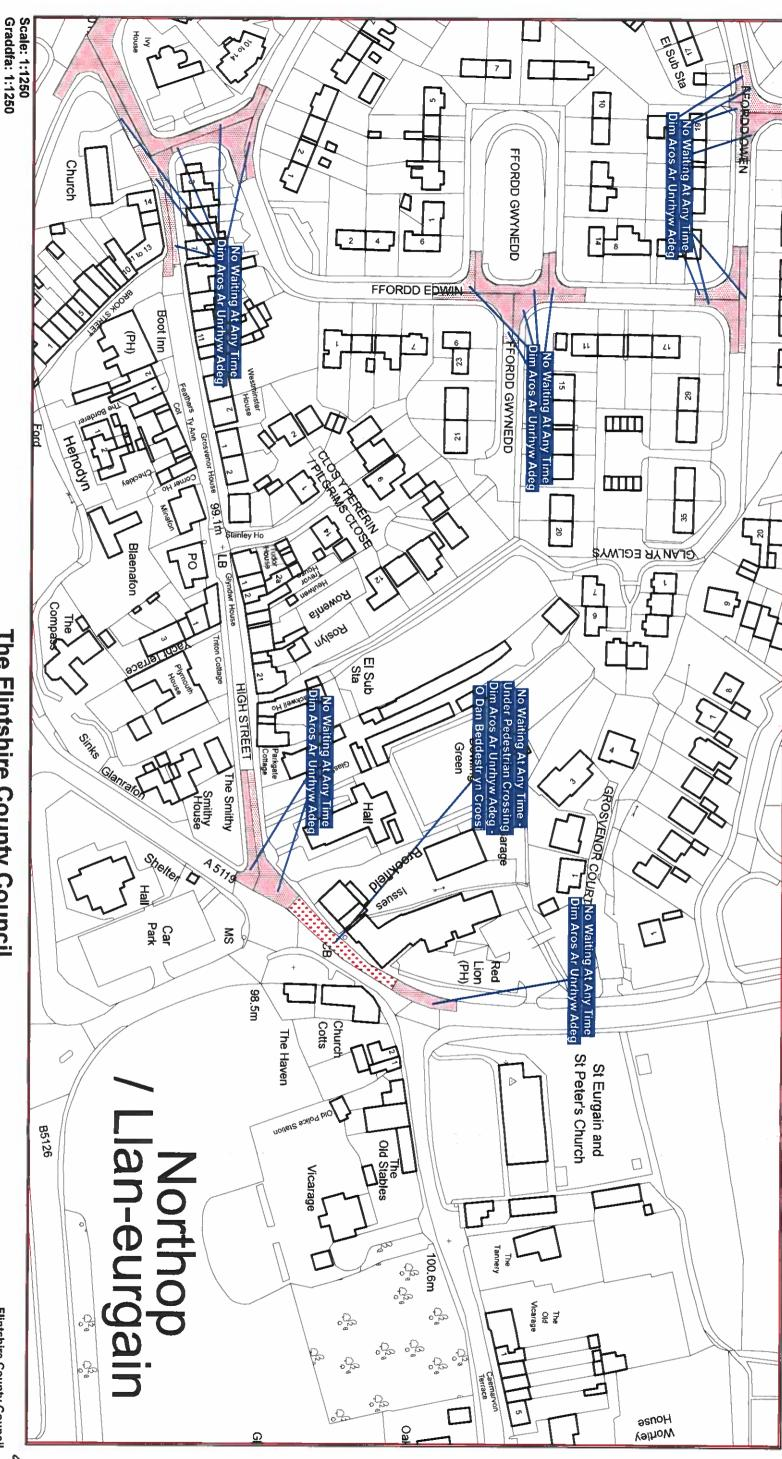


**Sheet Revision No: 2** 

Rhif Adolgiad Y Ddalen: 2

active from: 06 December 2021 weithredol o: 06 Rhagfyr 2021

Dalen yn Sheet



Atgynhyrchir y map hwn o ddeunydd yr Ordnance Survey gyda chaniatad yr Ordnance Survey ar ran Rheolwr Llyfrfa Ei Mawrhydi @Hawlfraint y Goron. Mae atgynhyrchu heb ganiatad yn torri hawlfraint y Goron a gall hyn arwain at erlyniad neu achos sifil. Rhif trwydded 100023386

This map is reproduced from Ordnance Survey material with the permission of Ordnance Survey on behalf of the Controller of Her Majesty's Stationary Office ©Crown Copyright. Unauthorised reproduction infringes Crown Copyright and may lead to prosecution or civil proceedings. Licence No. 100023386

The Flintshire County Council

(Prohibition and Restriction of Waiting and Loading and Parking Places) (Civil Enforcement and Consolidation) (Amendment No 41) Order 20 021

(Gwahardd a Chyfyngu Aros a Llwytho a Mannau Parcio)

Gorchymyn Cyngor Sir Y Fflint

(Gorfodi Sifil a Chydgyfnerthu) (Gwelliant 41) 2021

Flintshire County Council Environment Directorate County Hall Mold CH7 6NF

Cyngor Sir Y Fflint Cyfarwyddiaeth yr Amgylchedd Neuadd Y Sir Yr Wyddgrug CH7 6NF

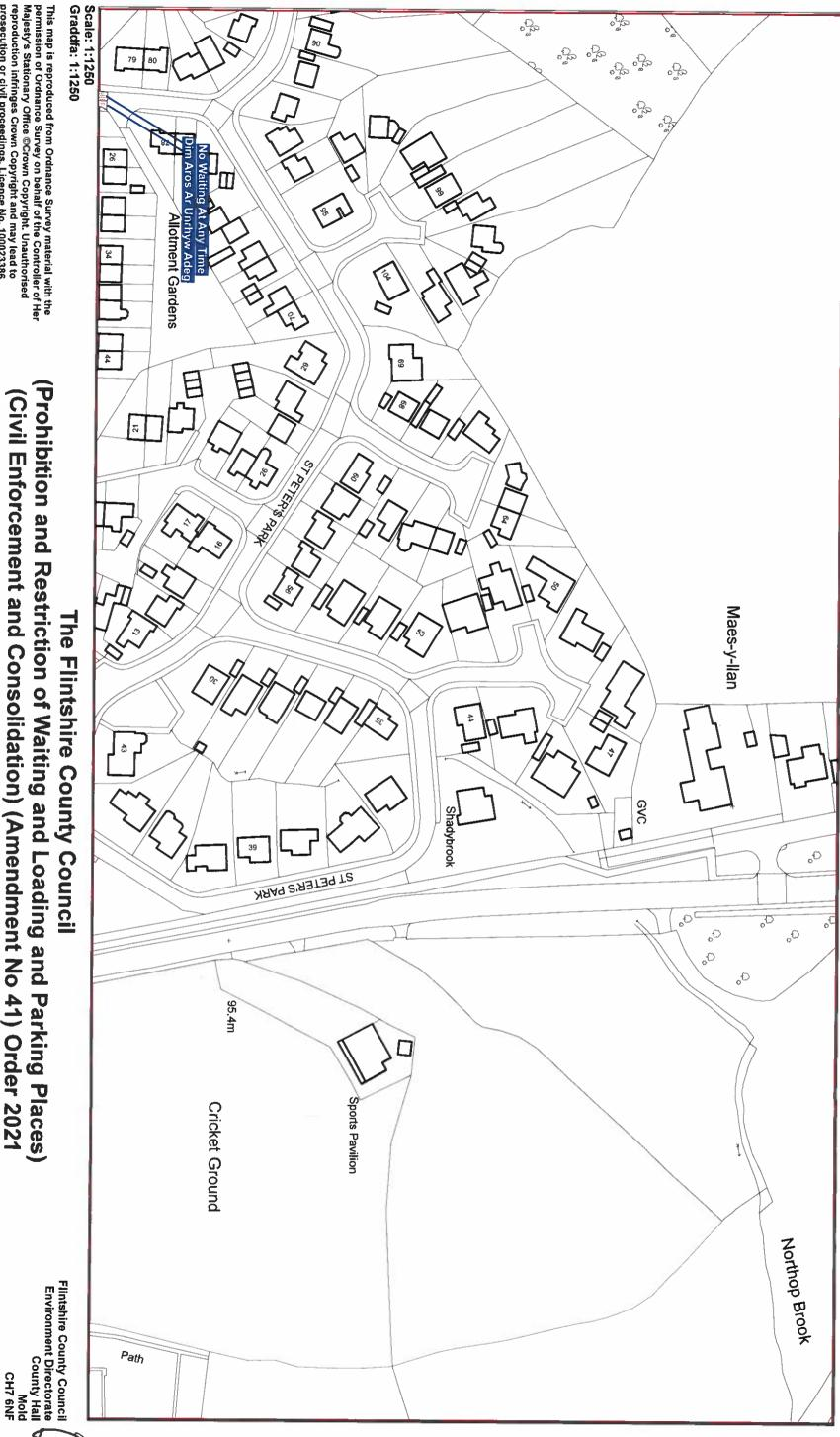
**AREA CODE: AL75 COD ARDAL: AL75** 



**Sheet Revision No: 1** 

Rhif Adolgiad Y Ddalen: 1

Dalen yn Sheet active from: 06 December 2021 weithredol o: 06 Rhagfyr 2021



Atgynhyrchir y map hwn o ddeunydd yr Ordnance Survey gyda chaniatad yr Ordnance Survey ar ran Rheolwr Llyfrfa Ei Mawrhydi @Hawlfraint y Goron. Mae atgynhyrchu heb ganiatad yn torri hawlfraint y Goron a gall hyn arwain at erlyniad neu achos sifil. Rhif trwydded 100023386

This map is reproduced from Ordnance Survey material with the permission of Ordnance Survey on behalf of the Controller of Her Majesty's Stationary Office @Crown Copyright. Unauthorised reproduction infringes Crown Copyright and may lead to prosecution or civil proceedings. Licence No. 100023386

(Gwahardd a Chyfyngu Aros a Llwytho a Mannau Parcio) (Gorfodi Sifil a Chydgyfnerthu) (Gwelliant 41) 2021 Gorchymyn Cyngor Sir Y Fflint (Prohibition and Restriction of Waiting and Loading and Parking Places)

(Civil Enforcement and Consolidation) (Amendment No 41) Order 20

021

Cyngor Sir Y Fflint Cyfarwyddiaeth yr Amgylchedd Neuadd Y Sir Yr Wyddgrug CH7 6NF

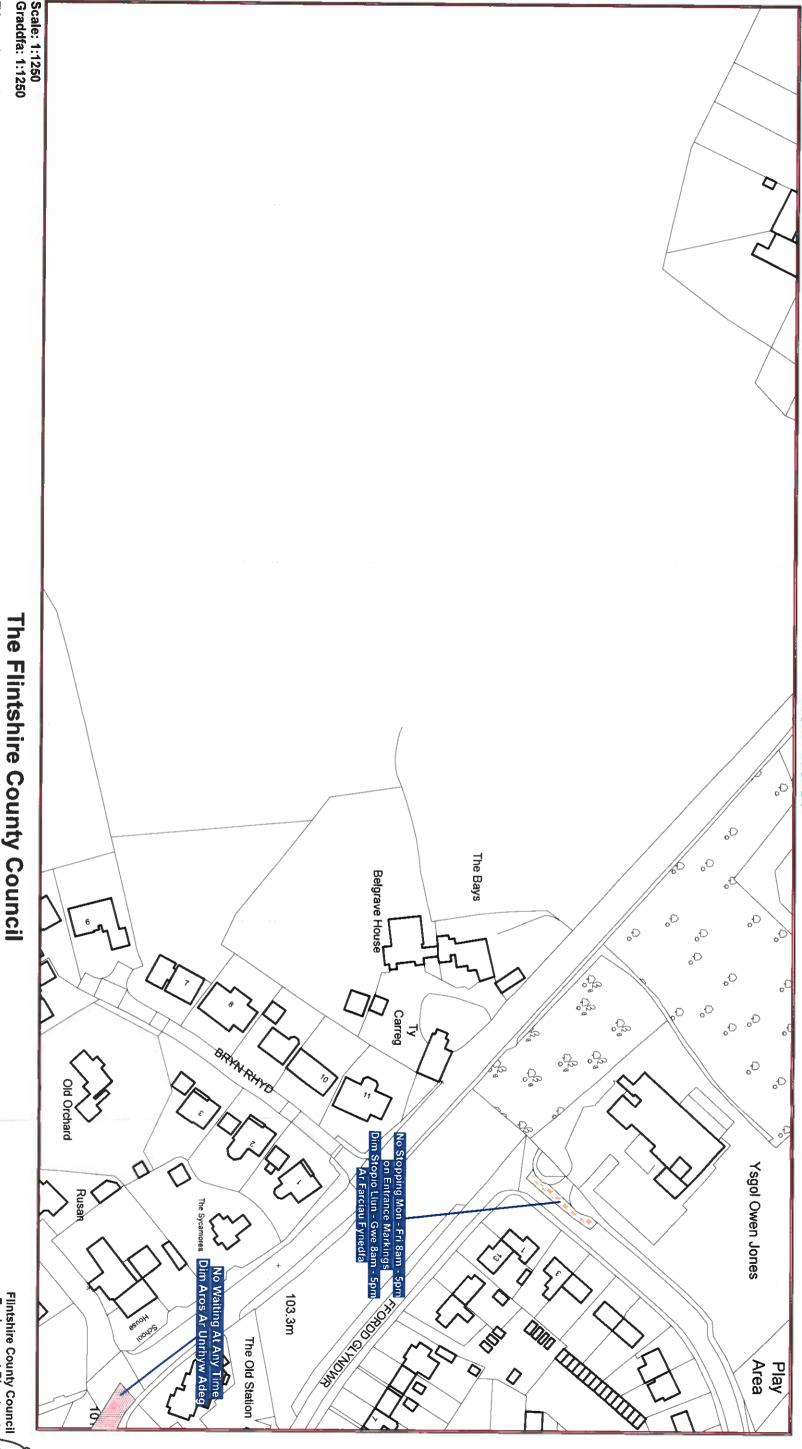
**COD ARDAL: AK76 AREA CODE: AK76** 



**Sheet Revision No: 2** 

Rhif Adolgiad Y Ddalen: 2

Dalen yn Sheet active from: 06 December 2021 weithredol o: 06 Rhagfyr 2021



This map is reproduced from Ordnance Survey material with the permission of Ordnance Survey on behalf of the Controller of Her Majesty's Stationary Office ©Crown Copyright. Unauthorised reproduction infringes Crown Copyright and may lead to prosecution or civil proceedings. Licence No. 100023386

Atgynhyrchir y map hwn o ddeunydd yr Ordnance Survey gyda chaniatad yr Ordnance Survey ar ran Rheolwr Llyfrfa Ei Mawrhydi ©Hawlfraint y Goron. Mae atgynhyrchu heb ganiatad yn torri hawlfraint y Goron a gall hyn arwain at erlyniad neu achos sifil. Rhif trwydded 100023386

(Prohibition and Restriction of Waiting and Loading and Parking Places) Civil Enforcement and Consolidation) (Amendment No 41) Order 20 021

(Gwahardd a Chyfyngu Aros a Llwytho a Mannau Parcio)

Gorchymyn Cyngor Sir Y Fflint

(Gorfodi Sifil a Chydgyfnerthu) (Gwelliant 41) 2021

Flintshire County Council
Environment Directorate
County Hall
Mold
CH7 6NF

Cyngor Sir Y Fflint Cyfarwyddiaeth yr Amgylchedd Neuadd Y Sir Yr Wyddgrug CH7 6NF

## FFORDD OWEN, FFORDD GWYNEDD, FFORDD GLYNDWR, FFORDD EDWIN HIGH STREET, ST PETERS PARK AND CONNAHS QUAY ROAD, NORTHOP PROPOSED PROHIBITION OF WAITING AT ANY TIME

## Statement of Reasons for Proposing to Make the Order

Flintshire County Council propose to introduce No Waiting at Any Time (double yellow lines) in the roads as listed above.

The No Waiting At Any Time restrictions are intended to address indiscriminate parking, maintain visibility and to ensure that the junctions are not obstructed by parked vehicles.

Parking at junctions, regardless of the presence of yellow lines, is an offence and the restrictions provide a visual deterrent to reinforce this message. At present, should vehicles be parked within 10 metres of a junction, an act of criminality may be committed and would therefore be subject to enforcement action by North Wales Police. Furthermore the Highway Code states that vehicles should not park near or on a junction as they may cause obstruction and compromise safety for all road users.

The Introduction of the Limited Waiting restrictions, will improve pedestrian safety through the removal of parked vehicles at key locations, whilst reducing congestion and improving traffic flow around Ysgol Owen Jones.

In the interests of road safety, the proposals are necessary to avoid danger to people or other traffic using the road, or preventing danger arising.

The County Council continues its responsibility to consider the provision of convenient and safe movement of motor vehicles and other traffic, and the proposed measures are aimed at ensuring that danger is minimised to vulnerable road users aswell as improving the amenities of the locality.

The proposals are detailed in the Public Notice and in the proposed Order

Dated this 11th day of September 2020

Stephen O Jones,

Chief Officer (Streetscene & Transportation),

County Hall,

Mold.

Flintshire.

CH7 6NF

